

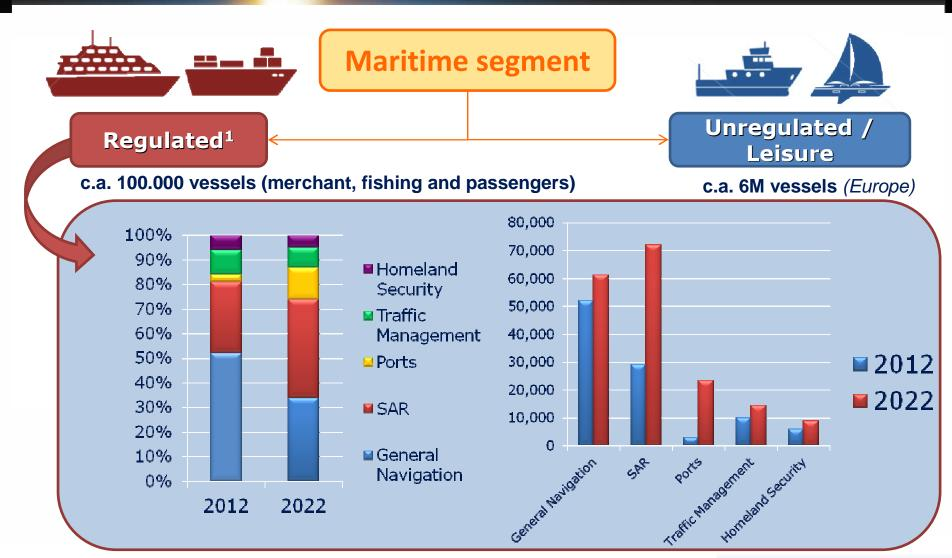
## **Galileo and EGNOS Applications**



Pieter De Smet, European Commission ICG Conference, Dubai, 10 November, 2013



### Installed base dominated by leisure GNSS devices, general navigation and SAR leading in regulated

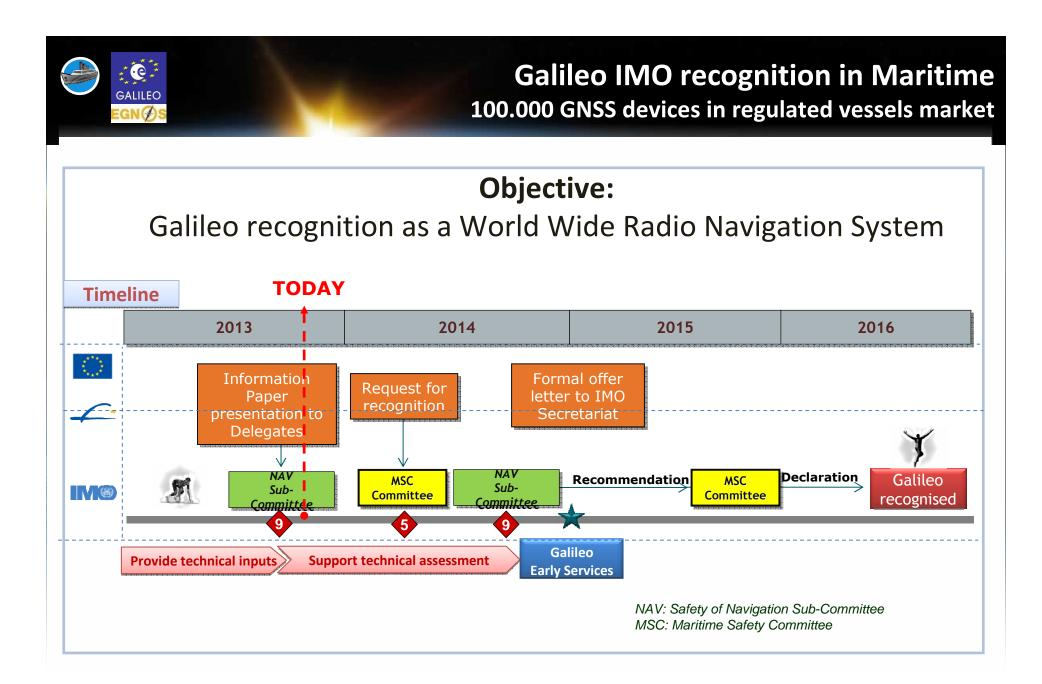


<sup>1</sup> IMO SOLAS Convention – International Maritime Organisation – Safety of life at sea




· e

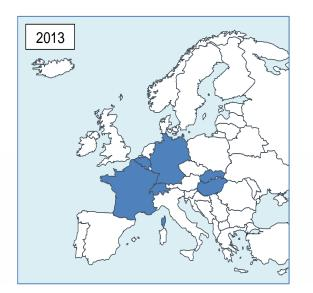
GALILEO











#### 2011:

✓ Germany, Switzerland and Slovakia started using GPS solutions for road tolling schemes

#### 2012:

✓ France announced EGNOS implementation in the ECOTAXE tolling scheme

#### 2013:

✓ **Belgium** announced a GNSS tolling scheme for trucks including EGNOS and Galileo

 ✓ Hungary launched a new GNSS based tolling scheme on 1<sup>st</sup> July (EGNOS enabled)





## Intelligent Transport Systems (ITS)



- New **ITS applications** are foreseen supported by positioning and connectivity embedded within the vehicle
  - ✓ Safety: Driver advisories and warnings
  - ✓ Infrastructure: Dynamic traffic management



New eCall regulation in Europe for automatic emergency assistance is also expected to accelerate the business case for these new concepts

# These developments drive new requirements for vehicle positioning



