

## COMMERCIAL APPLICATIONS OF GLOBAL NAVIGATION SATELLITE SYSTEMS

UN – Vienna, February 17<sup>th</sup> 2014

## **Telespazio**

Telespazio, a joint venture between Finmeccanica (67%) and Thales (33%), is one of the thorld's leading players in satellite services. Telespazio is a leading company in sectors that are becoming increasingly important for public institutions, business operators and consumers, with activities ranging from the design and development of space systems to the management of launch services and in orbit satellite control; from Earth observation services, integrated communication, satellite navigation and localisation, to scientific programmes.

Telespazio relies on a wealth of experience of the highest level, stemming from technological expertise acquired over 50 years of business practice. The Company's experience is also drawn from the management of space infrastructure - including the Fucino Space Centre, the world's largest civilian teleport - as well as from its involvement in major space programmes, including: Galileo, EGNOS, Copernicus, COSMO-SkyMed, SICRAL and Göktürk.

The company covers the whole space market value chain through its four business units: Satellite Systems & Applications, Satellite Operations, Geoinformation and Networks & Connectivity.

The company, headquartered in Rome, Italy, employs approximately 2500 people. It relies on an international network of space centres and teleports and operates worldwide through many subsidiaries, in France, Germany, UK, Spain, Hungary, Romania, and has consolidated its presence in South America with Telespazio Brasil and Telespazio Argentina. It operates in the US via Telespazio North America. In Italy, the company is also present through e-GEOS (in which the Italian Space Agency holds a 20% interest).





# Telespazio on EGNOS and GALILEO

### Main Telespazio activities and competences



#### Operations

- BIGNOS SERVICE PROVISION 2014-2021
- EGNOS NLES Services
- HISTB and SPEED OPS
- EGNOS V3 OPS leader (Phase A, B)
- GIOVE-B OPS
  - Galileo IOV/FOC1 WP6 (Spaceopal)
- GCC 0&M



#### **EGNOS Service Provision & Applications**

- Several internal R&D activities
- Top SP user of EDAS
- Service prototyping leader on Road (SCUTUM, EGNOS2Road), Maritime/Rail/Multimodal (MENTORE, Medusa), Aviation (SENECA) in EU
- International relations outside EU such as Africa (METIS, Medusa, SIRAJ)

#### Simulation Engineering Tools

- Galileo System Simulation Facility (GSSF)
- Galileo GMS AIV Platform (AIVP)
- Galileo GCS Constellation Simulator (CSIM)
- Galileo Virtualisation & Training Platform
- GIOVE/Galileo Performance Centre
- Test Preparation and Validation Facility (TPVF)



#### Engineering & Consultancy

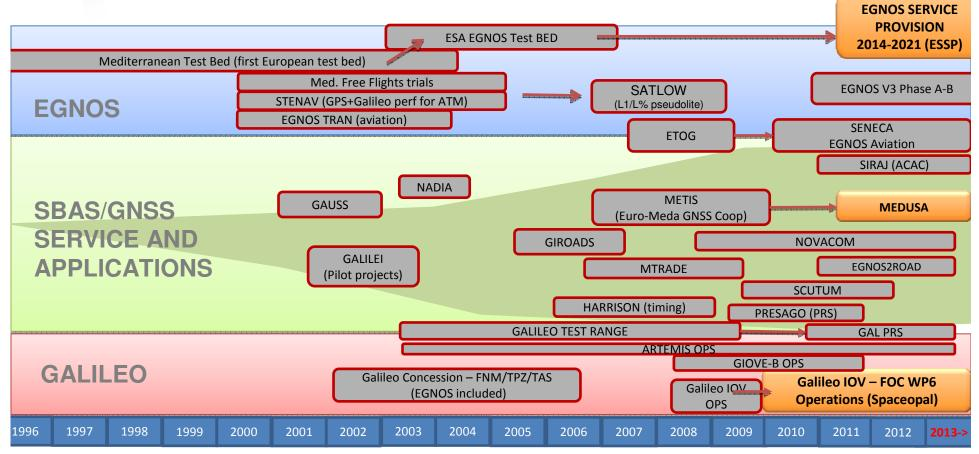
- Support to ESTEC & main National Space Agencies on GNSS/SBAS
- Engineering support at ESOC Navigation Facility
  - Support to German, UK, France & Italy GNSS industrials (Galileo system, GMS, security)
- SIOVE-M support (e.g. TGVF)

### Telespazio's role in GNSS

Telespazio is developing a wide range of applications based on Galileo, for civilian use (Open Signal and Commercial Services), as well as government use (Public Regulated Services).

- Galileo and EGNOS (European Geostationary Navigation Overlay Service), infrastructure that guarantees satellite navigation enhancement in Europe, will foster the development of applications for land, air, rail and maritime transport, telecommunications, Earth mapping, oil exploration and mining.
- For several years, Telespazio has been participating in satellite navigation projects. These include the SENECA programme supported by the Italian Space Agency and ENAV, for preparing Italian Aviation for the widespread use of satellite navigation based on EGNOS, and MEDUSA, a European program for introducing such services in the countries of the Mediterranean basin.
- Telespazio has also developed solutions for the tracking and tracing of hazardous materials, that has been longly tested by Italy's leading oil & gas company, ENI, for the management of over 300 vehicles, in the European projects such as SCUTUM for which Telespazio acted as coordinator.

# Telespazio on Satellite Navigation (since 1996)



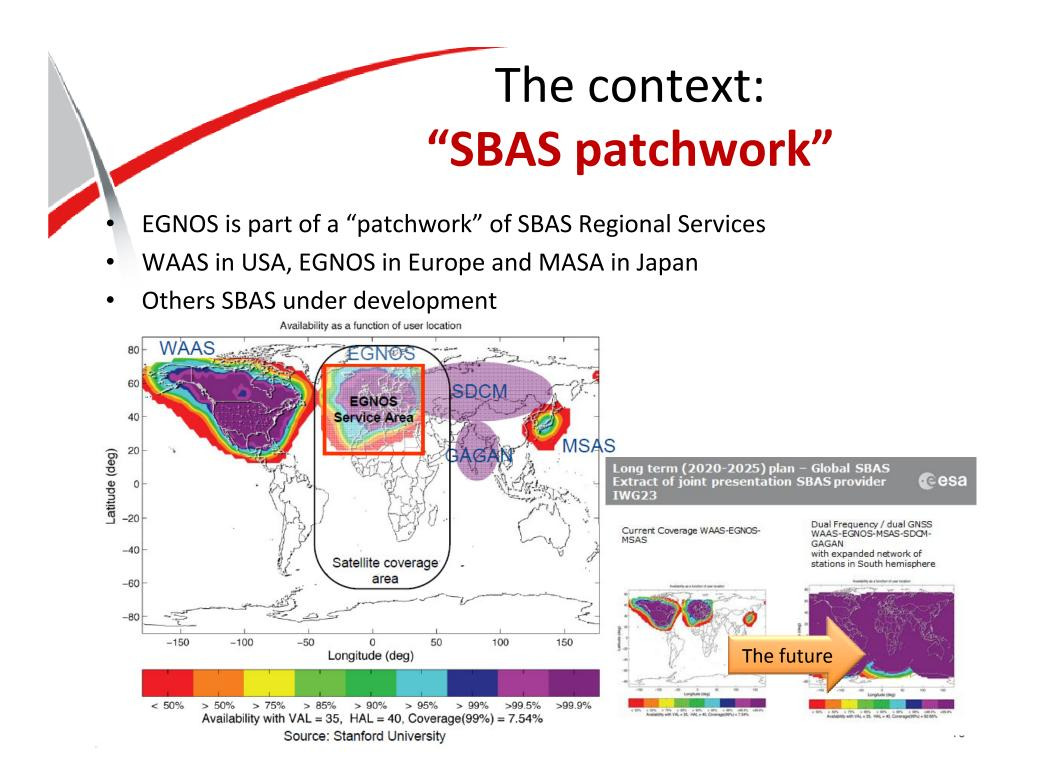
# Telespazio on EGNOS

## Service Provision contract (2014-2021)

- In July 2013 Telespazio won with ESSP the EGNOS Service Provision contract with European Commission for the period 2014-2021 (8 years, >€500M total budget)
- Telespazio is the key ESSP subcontractor for:
  - Maintenance (managing industry sub-contracts: Thales Alenia Space and British Telecom )
  - EGNOS promotion and user support (with a focus on road, maritime, rail, multimodal transport)
- The Telespazio Group is involved in this contract: TPZ Italy as prime (Rome), TPZ France (Toulouse) and TPZ Spain (Torrejon/Madrid)
- Telespazio is now on a unique position to support the EU effort in exploiting EGNOS including extension and evolutions
- Telespazio is supported by FINMECCANICA and THALES Companies for each specific market sector
- The Space Alliance with THALES ALENIA SPACE is a key element

# European effort on EGN (%)S

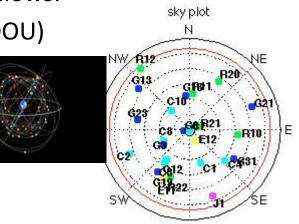
- EGNOS is the Europe's first venture into satellite navigation, improves the open public service offered by the USA's GPS
- EGNOS has been designed to address multi modal transport domain and based on international ICAO standard for SBAS (Satellite Based Augmentation System)
- It makes GPS suitable for safety critical applications (flying aircraft or navigating ships through narrow channels, accurate positioning of assets)
- EGNOS is operational since 2009 and delivers:
  - Open Service (OS): free access most of GPS receiver on the market
  - Safety of Life service (SoL): SBAS compliant, mainly aviation users
  - Commercial Service (CS): raw and processed data provision via terrestrial data link for added value services)
- EGNOS is fully integrated with GALILEO: the EU global Navigation System under completion
- See <u>www.egnos-portal.eu</u>



# The context: "System of Systems"

In the next year the GNSS context will evolve as follows:

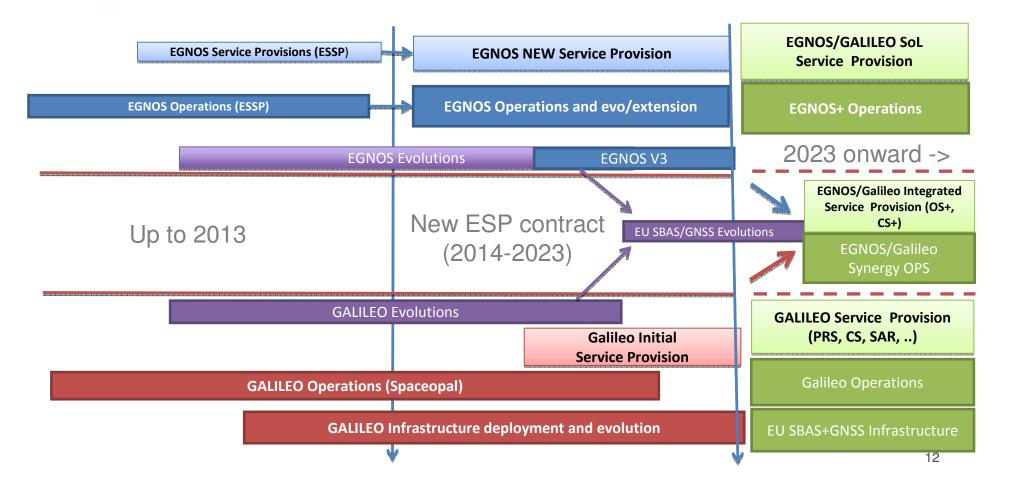
- 4 constellations (GPS, GLONASS, GALILEO, BEIDOU)
- More than 80 satellites
- Different Frequencies and signals
- Interoperability
- Full integration with SBAS regional services





# EU SBAS/GNSS Long Term vision

### EGNOS and GALILEO: a single effort, a single future

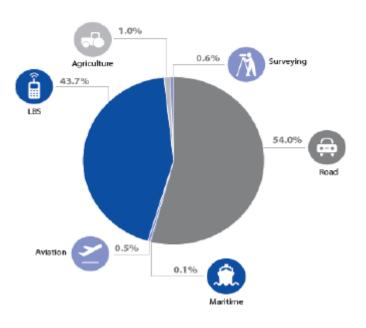


### **GNSS** services

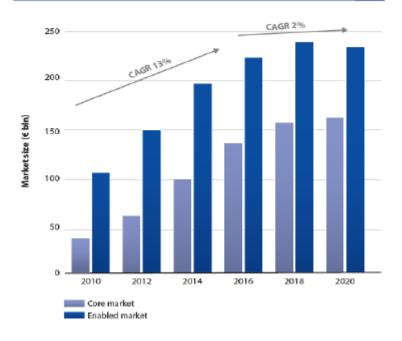
- 4 markets represent the highest number of users:
  - □ Road / Rail / Maritime ⇒ 54% of the market
  - □ LBS (Location Base Services) ⇒ 44% of the market
  - □ Agricolture ⇒ 1% of the market
  - □ Aviation ⇒ 0,5% of the market
- The choice of market segment is a function of the type of industry involved and of the related associated know-how
- Telespazio is positioning itself in particular:
  - > On the most important market (Road, Rail & Maritime)
  - > On more complex although with more limited % of the market (Avionics)
  - On the Galileo PRS (Public Regulated Service), the navigation service restricted to authorized governmental users in order to ensure high availability, reliability and continuity of service

### **GNSS** Market Analysis





#### Global GNSS market size (EUR bln)



#### EGMER (European GNSS Mission Evolution ) Consolidation Workshop , Brussels, 26-27 March 2013

### **GNSS** services

- Road : applications and services for
  - Safety
    - ✓ e-call
  - Logistics
    - Transport of dangerous goods
    - Urban fleets regulated / fleet professional
    - ✓ Freights / logistics
  - User demand
    - ✓ Tolling and pay-per-use
- Rail : applications and services for
  - > Safety
  - Logistics
    - Transport of dangerous goods
    - ✓ Freights / logistics
  - > Increasing of capacity and efficiency for all rail users
- Maritime : applications and services for
  - Safety / Navigation and Pilotage
  - Logistics / maritime logistics efficiency

### **GNSS** services

- □ Aviation : applications and systems for
  - Monitoring System
  - Data Analysis Tool
  - > GNSS Simulator
  - > Apron Management

## GNSS applications and services - Road



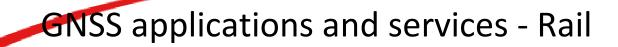
















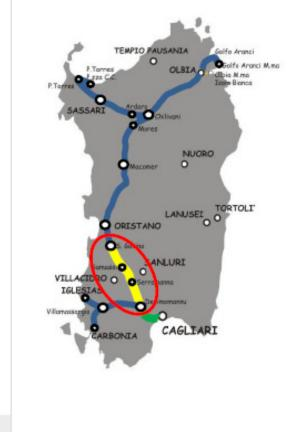




Ansaldo STS



### The Test Site – Olbia-Cagliari line (Sardinia)



#### Phase 1: 3InSat (satellite assets validation)

- >Total length: approximately 50 km
- Double track: to test train localization on parallel tracks
- Satellite localization system at SIL-4 level
- Multi-bearer TLC network
- Augmentation network validation
- Test Procedures validation
- Independent assessment by a NoBo (Italcertifer)

#### Phase 2: ERSAT (ERTMS on Satellite)

- deployment of an ERTMS-ETCS system
- integration of satellite localization SIL-4
- integration of a multi-bearer TLC network
- EGNOS "adaptation"
- fixed block (L2) train separation
- Moving block (L3)
- Certification



## GNSS applications and services - Maritime



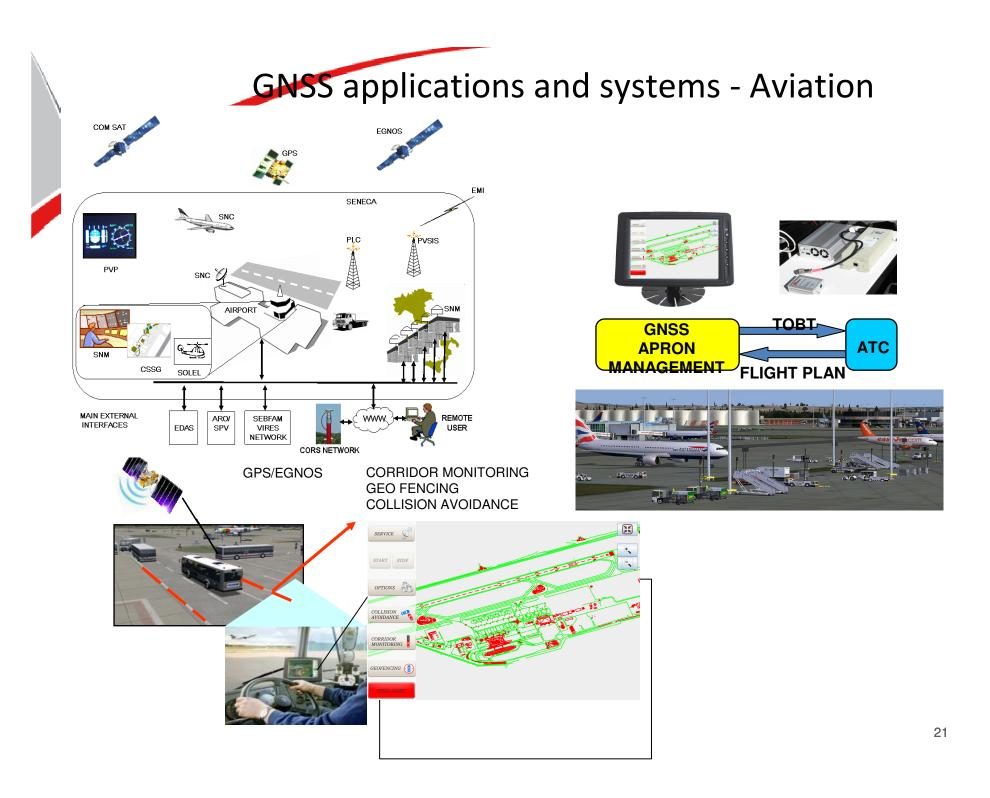
Maritime Applications Rostock

USER PROFILE	TYPE OF SERVICE	PERFORMANCE
Broad@Sea 50	Internet Access	128 - 640 Kb/s
Broad@Sea 100	Internet Access+VoIP	128 - 640 Kb/s
Broad@Sea 200	Internet Access+VoIP	256 - 1024- Kb/s
Broad@Sea 500	Internet Access+VoIP	512 - 2048- Kb/s

# Maritime Broadband

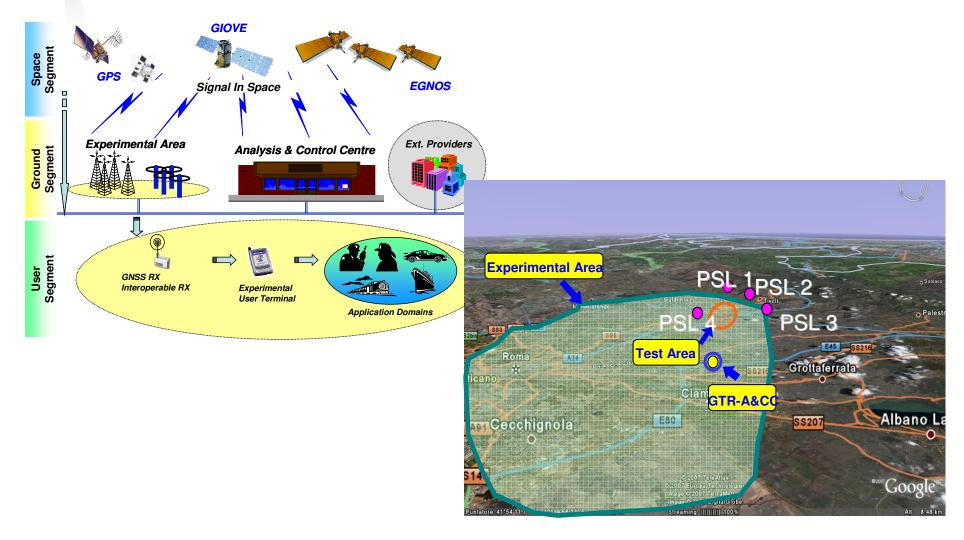






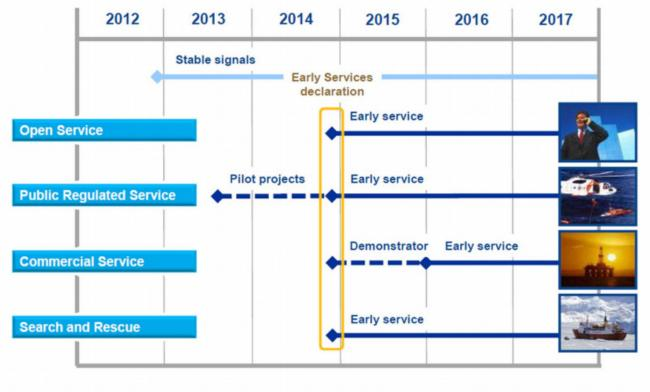
## GNSS applications and systems GALILEO Test Range

GNSS applications and systems developed and experimented also in the frame of the Galileo Test Range (GTR)



## **Galileo Services Provision Timeline**

Early services will be provided from 2014 with a gradual transition towards full services as more satellites become available





### What's next

### From Technology Demonstration to Commercial Implementation

#### Key factors

- Continuous availability
- Security
- Certification

In order to be ready to provide value added services, the applications proposed by service providers should be subject to a verification and validation process, to check the compliance to regulations.

- A reference center should be needed to carry on the technical validation activities e.g. for road applications
- European networking with centres in other EU countries (such as in Germany)

EGNOS extension to East EU and Middle-East areas and Africa now under evaluation