





AI FOR PLANETARY STEWARDSHIP REFORESTATION





MAPPING FORESTS ENVIRONMENTS AND LANDSCAPES



ECOSYSTEM
DYNAMICS AND
MODELLING

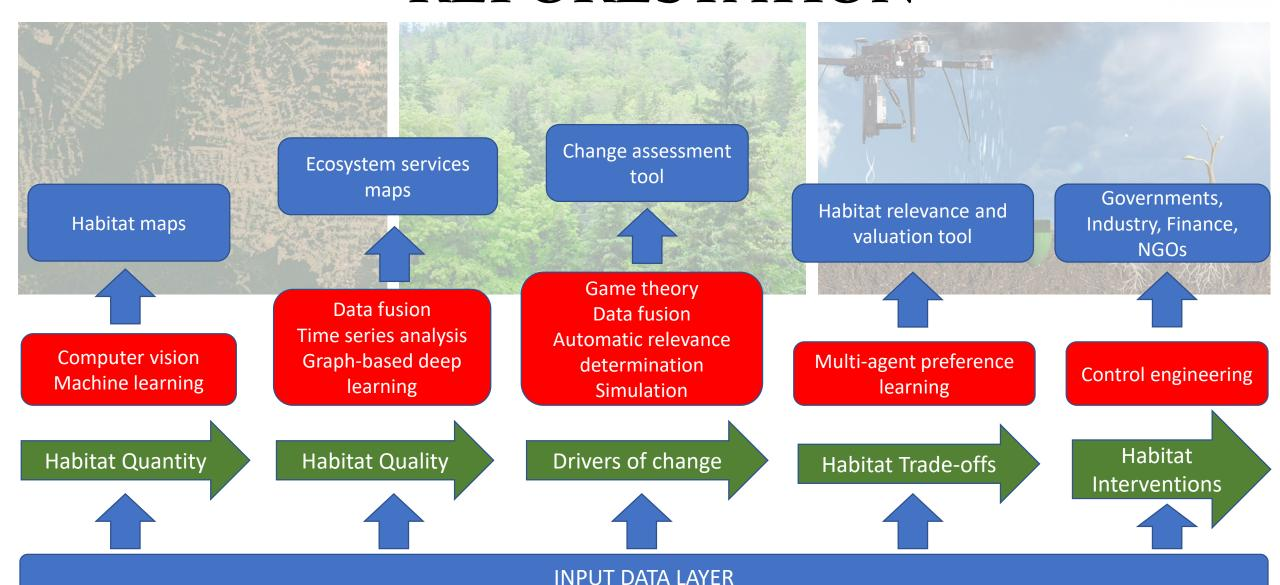


REPLANTING OF FORESTS



MAI FOR PLANETARY STEWARDSHIP REFORESTATION







AI FOR PLANETARY STEWARDSHIP









WEATHER/CLIMATE
WATER
FORESTS
OCEANS
CROPS
CITIES

CONSUMPTION
SUPPLY CHAINS
ECONOMICS
BEHAVIOUR
MIGRATION


HUMAN HEALTH WELL-BEING ANIMAL HEALTH



AI FOR PLANETARY STEWARDSHIP









DATA SOURCES


AI TOOLKIT




AI FOR PLANETARY STEWARDSHIP









ON-BOARD AI

ADAPTIVE OPTICS

DEBRIS MONITORING AND REMOVAL

IN-ORBIT SERVICING

NOVEL INSTRUMENTS

CONSTELLATION MANAGEMENT





DIGITAL TWIN EARTH

- Precursor Project supporting definition of a digital twin
- Establishing solid scientific and technical basis
- Working towards a roadmap
- Four precursor projects:
- FORESTCLIMATE
- HYDROLOGY FOOD SYSTEMS

Benefits:

- Routine monitoring
- Short term policy development
- Long term policy development











DIGITAL TWIN EARTH

FOOD SYSTEMS



EXTREME PRECIPITATION



GLOBAL CROP GROWTH MODELS



CROP LAND USE ASSESSMENT

AI PROCESSING

AI DOWNSCALING











DIGITAL TWIN EARTH



Months 0 to 3 Definition of requirements and technical specifications

Months 3 to 9
Demonstration exercise and prototyping

Month 9 to 12 Scientific & Technical Roadmap









COLLABORATIVE MECHANISMS AND PEOPLE





- Dr Nafeesa Dajda
- Peter Beaumont



- Prof. Michael Obersteiner
- Dr Duncan Watson-Parris
- Dr Steve Reece

Prof. Yarin Gal

• Dr Gunes Baydin

• James Parr



• Dr Gabriele DeCanio



