

HOW TO MAKE BUSINESS WITH SPACE SERVICES IN THE AREA OF EARTH OBSERVATION BEST PRACTICE EXAMPLES

Dr. Christian Hoffmann CEO I GeoVille



Information Systems and Data Processing GmbH

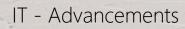
World Space Forum 2019



FROM AN AGE OF DATA STARVATION TO AN ERA OF INFORMATION ABUNDANCE









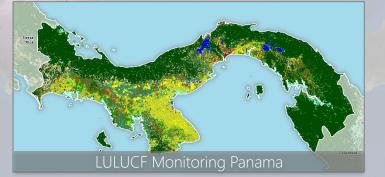
Satellite launches





BEST PRACTICE POLICY IMPLEMENTATIONS

TREMOVERNMENTAL PANEL ON "Remote sensing is particularly well suited to completely identify lands."



Earth observation supports LULUCF reporting obligations

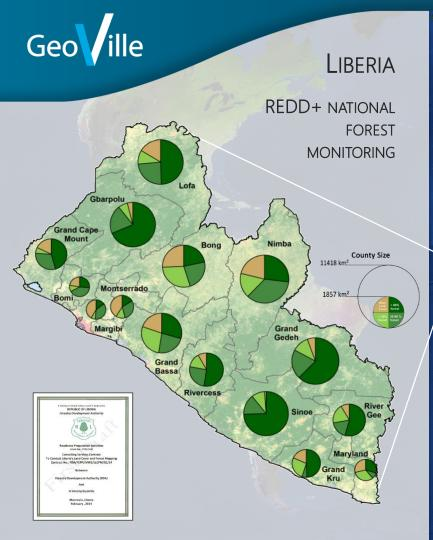


BEST PRACTICE POLICY IMPLEMENTATIONS

CAP CONTROLS WERE YESTERDAY

CAP MONITORING IS TODAY AND TOMORROW

Moving from operational Copernicus products to post-2020 CAP monitoring



BEST PRACTICE TECHNICAL ASSISTANCE

What are estimated carbon stock changes and greenhouse gas emissions/removals?



SAO TOMÉ CLIMATE CHANGE IMPACT ASSESSMENT

High Resolution Coastal Change Maps for São Tomé and Príncipe Extension



BEST PRACTICE TECHNICAL ASSISTANCE

How is sea level rise effecting the shoreline and surrounded villages?

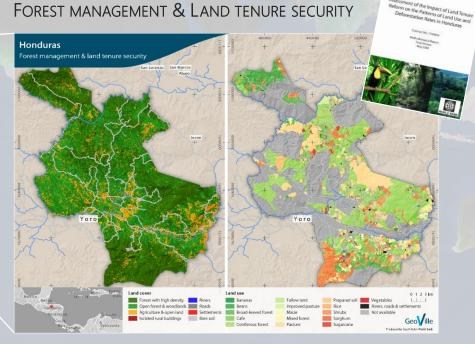


BEST PRACTICE TECHNICAL ASSISTANCE

ient of the Impact of Land Tenure

HONDURAS

FOREST MANAGEMENT & LAND TENURE SECURITY



DO MICRO CREDITS LEAD TO MORE SUSTAINABLE USE OF FOREST RESOURCES?



IT'S TIME FOR NEW, SUCCESSFUL APPROACHES!

TRANSFORMATION OF EARTH OBSERVATION DATA INTO REPORTABLE INFORMATION

EXTRACT VALUABLE INFORMATION QUICKLY AND RELIABLY FROM THE LARGE AMOUNTS OF DATA THAT POUR IN FROM SATELLITES!





LandMonitoring.Earth

Global Land Cover Monitoring System



MONITORING ENVIRONMENTAL, ECONOMIC AND SOCIAL CHANGE WORLDWIDE

- / High spatial resolution
- ✓ Dense time intervals
- ✓ Petabytes of EO data
- Supercomputing power
- Deep learning analytics
- ✔ Fully-automatic



LandMonitoring.Earth



IS THIS A SUSTAINABLE WAY TO MANAGE LAND?






HOW CAN WE SOLVE CONFLICTING WATER NEEDS IN THIS DELTA ?





ARE THESE MANGROVES ENDANGERED FROM SHIPPING?





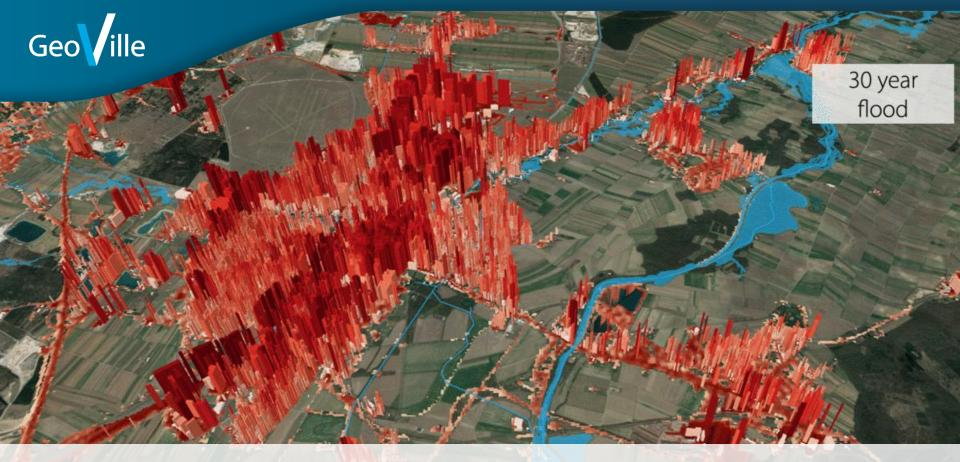
LandMonitoring.Earth

HOW RAPID IS DEFORESTATION ADVANCING?



ARE POLITICAL SYSTEMS INFLUENCING LAND USE?

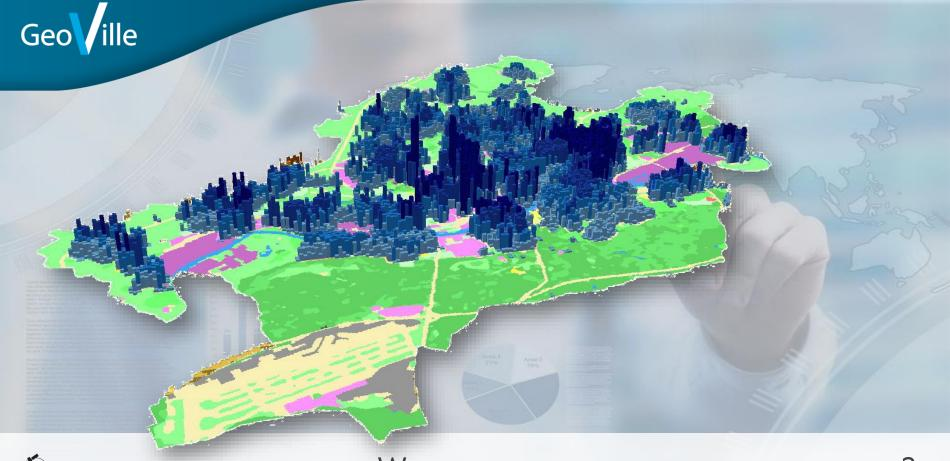






HOW MANY PEOPLE ARE EXPOSED TO FLOODING?

Source: EEA (modified by GeoVille), OSM, Land Niederösterreich



LandMonitoring.Earth

WHERE ARE PEOPLE DURING DAY AND NIGHT?





20 YEARS INTO THE FUTURE









Armada of satellites

Quantum computing

Theory of mind

Vertical integration

... LEADING TO SEAMLESS AND REAL-TIME ENVIRONMENTAL MONITORING WITH LONG-TERM FORECASTING CAPABILITIES FOR INFORMED DECISION MAKING