

ZACube-2 pioneering South Africa's indigenous capability in maritime domain awareness solutions for Africa

56th Session of the Scientific and Technical Subcommittee

UNOOSA, 19 February 2019







Agenda

African maritime domain

South African maritime domain

South African "ZACube" nanosatellite missions

Future constellations

Africa is a vast continent.



- Africa is a vast continent.
- Covers 22% of the Earth's land surface.



- Africa is a vast continent.
- Covers 22% of the Earth's land surface.
- Accounts for 15% of the world's human population.





Africa is a vast continent.

 Covers 22% of the Earth's land surface.

 Accounts for 15% of the world's human population.







- Its coastline spans ¾ of the circumference of the Earth.
- 38 African countries are coastal or island states.
- Half of its over 100 port facilities handle containers and various forms of cargo.



2050 Africa Integrated Maritime Strategy

- Africa's inland waters, oceans and seas are under pressure.
- International trade is very critical to many African economies, with over 90% of Africa's imports and exports conducted by sea.





2050 Africa Integrated Maritime Strategy

The overarching vision of the 2050 AIM Strategy is to

- foster increased wealth creation from Africa's oceans and seas by
- developing a sustainable thriving blue economy in a
- secure and environmentally sustainable manner.





African Space Programme

40 AUC objectives



35 serviced by space applications African Space Programme



Operation Phakisa

- Presidential priority initiative
- Government, civil society, private sector, academia and other stakeholders plan together and collaborate in unlocking the economic potential of South Africa's Oceans

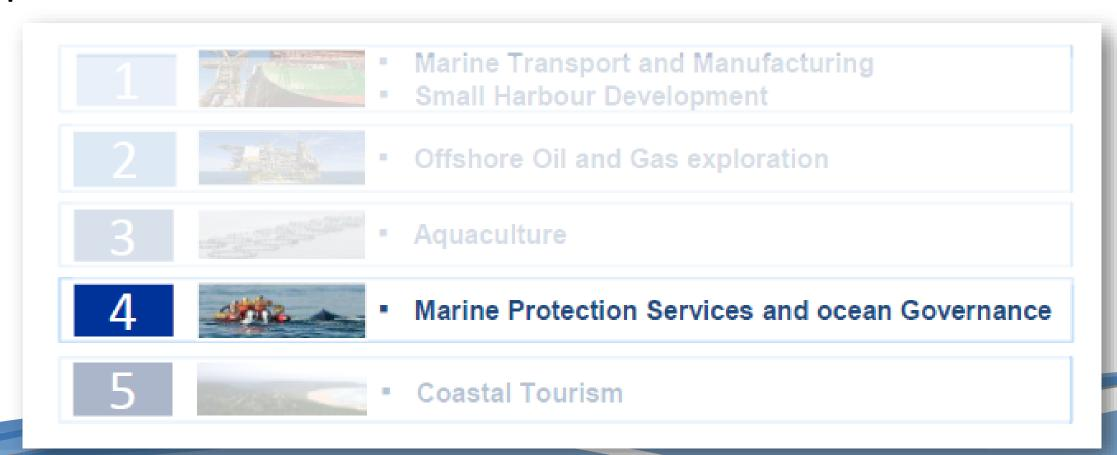




Operation Phakisa focus areas



Operation Phakisa focus areas



MPSG focus area

National Oceans and Coastal Information Management











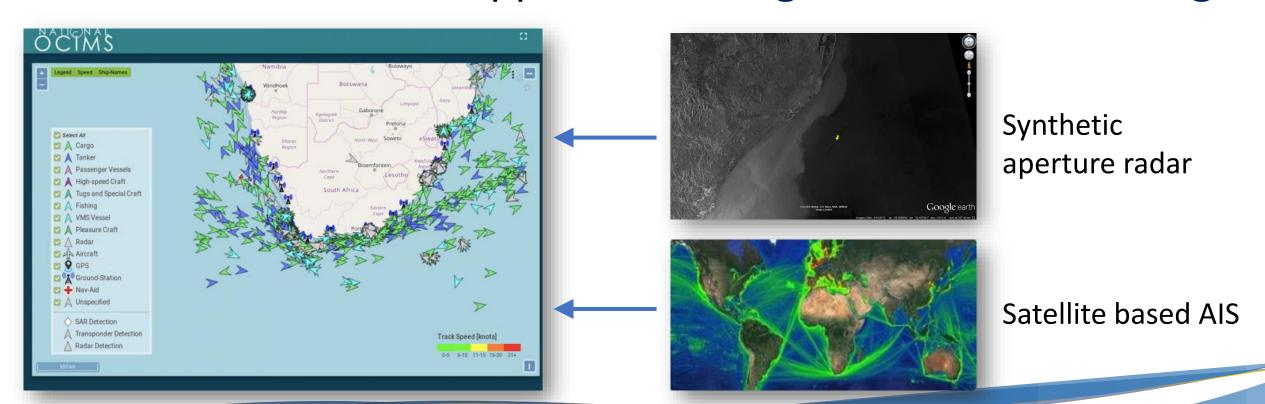




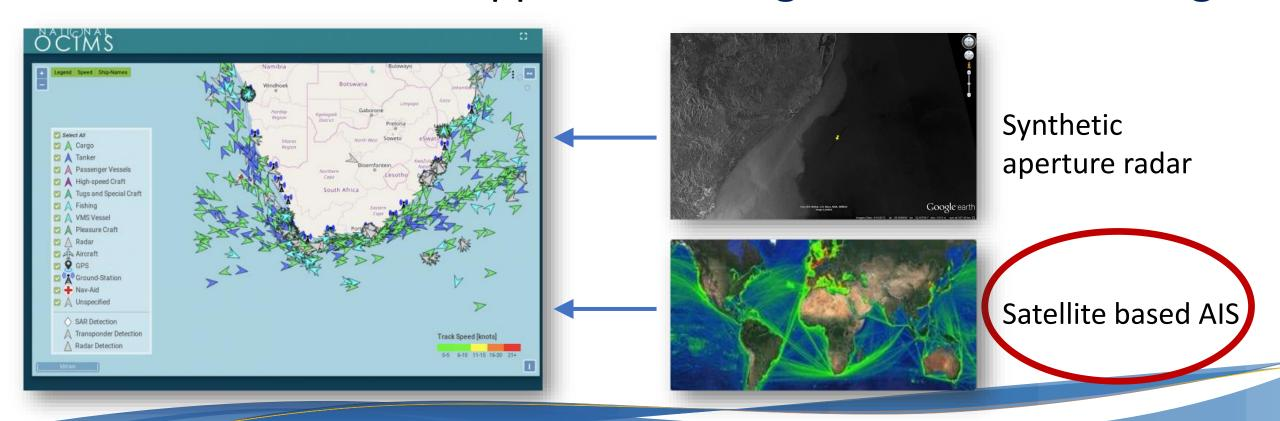
Decision support tools for:

- Marine spatial planning
- Coast flood hazard
- Harmful algae bloom
- Water quality
- Sea state
- Marine domain awareness

OCIMS MDA decision support tool Integrated Vessel Tracking




OCIMS MDA decision support tool Integrated Vessel Tracking



Satellite MDA applications AIS and VDES

AIS

- Automatic tracking systems used for vessel traffic services
- Now also satellite based
- Provides
 - identification
 - position
 - course
 - speed
 - etc



VDES

- AIS+
- Higher bandwidth
- Maritime machine to machine communications
 - Ship-ship
 - Ship-shore
 - Ship-satellite



It is up to us to ensure that Africans are not only treated as consumers of technology, but also as developers and managers of innovation.

Honourable Mr Cyril Ramaphosa, President of the Republic of South Africa



Strategic Plan 2015 - 2020

- Strengthening and expanding existing Human Capacity
 Development programmes like the satellite engineering programme at the Cape Peninsula University of Technology
- Manufacturing, integrating, testing and launching EOSat1 and ZACUBE-2.
- Manufacturing and launching South Africa's first indigenous cube satellite constellation to provide automatic identification system services to Operation Phakisa and the African continent.

ZACube-1, launched 21 November 2013, Africa's first!











ZACube-2, launched 27 December 2018









ZACube-2, launched 27 December 2018



- Primary payload:
 - AIS receiver




• Secondary payload:



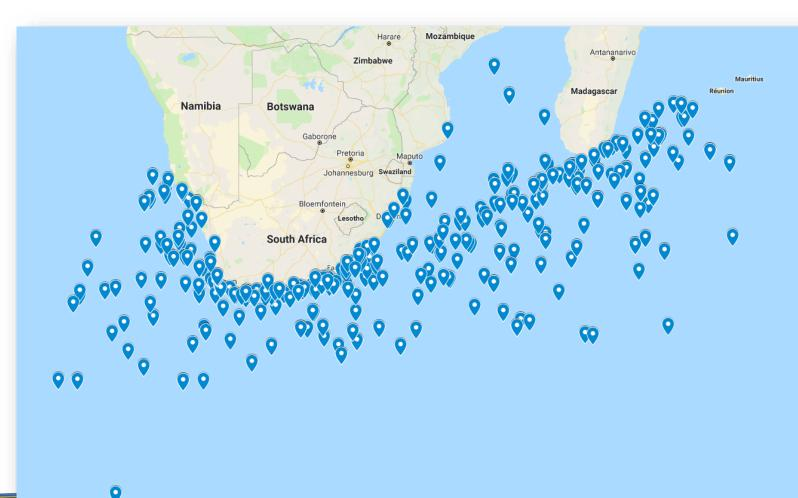
- K-line camera for forest fire detection
- Communications
 - VHF, UHF, S- and X-bands



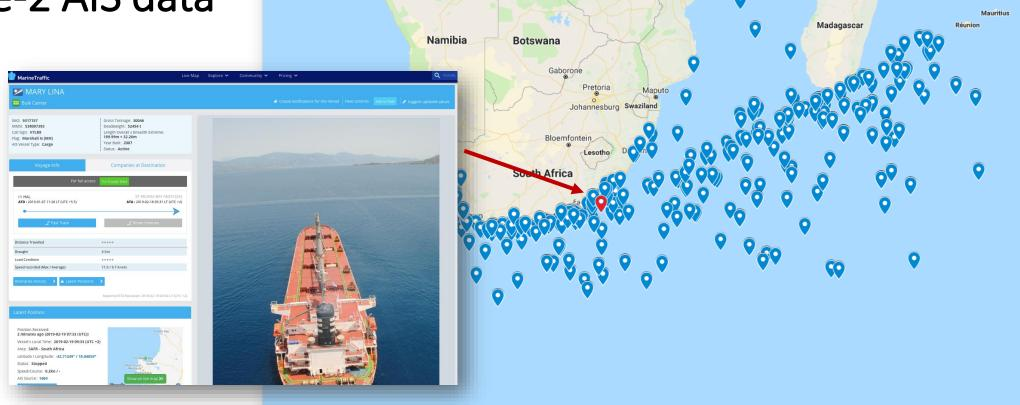
3-axes stabilisation



ZACube-2 AIS data



ZACube-2 AIS data

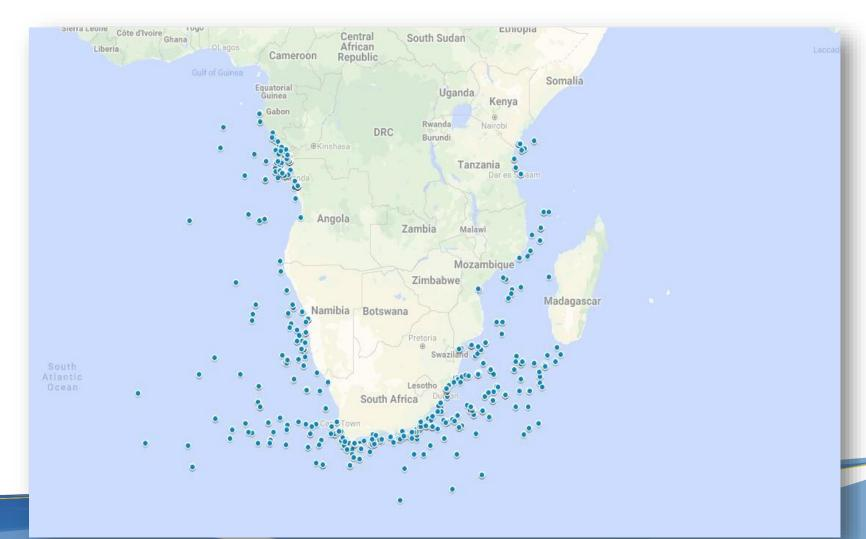


Mozambique


Zimbabwe

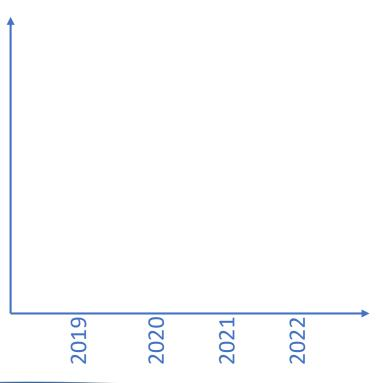
Antananarivo

ZACube-2 AIS data






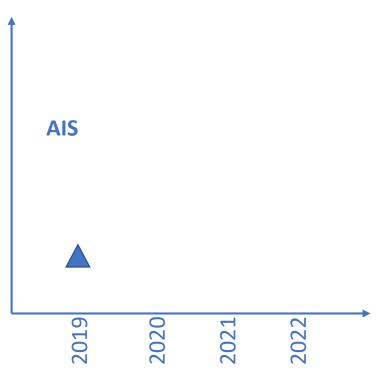








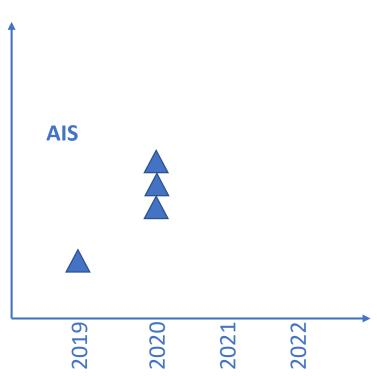








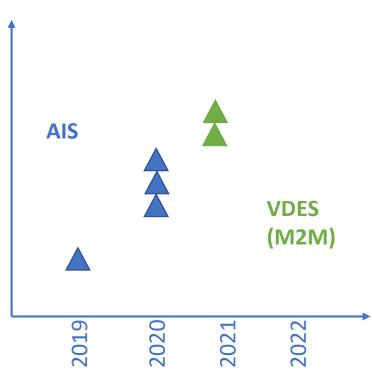









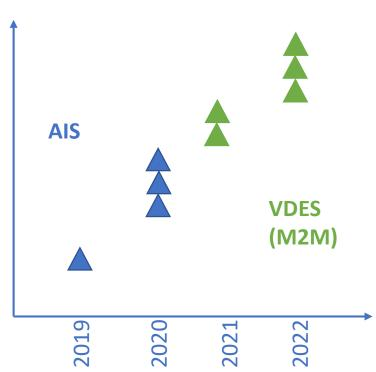














Thank You


Dankie

Ngiyathokoza

Enkosi

Ngiyabonga

Ke A Leboga



French South African Institute of Technology

http://www.cput.ac.za/fsati



Ke A Leboha

Ke A Leboga

Ngiyabonga

Ndi A Livhuha

Ndza Khensa