

#### INTERNATIONAL CHARTER SPACE & MAJOR DISASTERS

# International Charter ,Space and Major Disasters'

## Space satellite data for relieving organizations in the event of disasters

Claire Tinel, CNES (French space agency)
COPUOS STSC 56<sup>th</sup> session, 20 February 2019



#### History

Following UNISPACE III in 1999, the International Charter 'Space and Major Disasters' was established by the Space Agencies of Europe (ESA), France (CNES), and Canada (CSA).

The Charter was declared operational as of November 2000.







#### Purpose and scope

The Charter supports with space-based data and information emergency response after sudden major disasters, such as

- Natural events: floods, storms, earthquakes, fires, volcanic eruptions, landslides etc.
- Man-made events: large industrial accidents and oil spills

The Charter does <u>not</u> cover emergencies caused by armed conflicts.







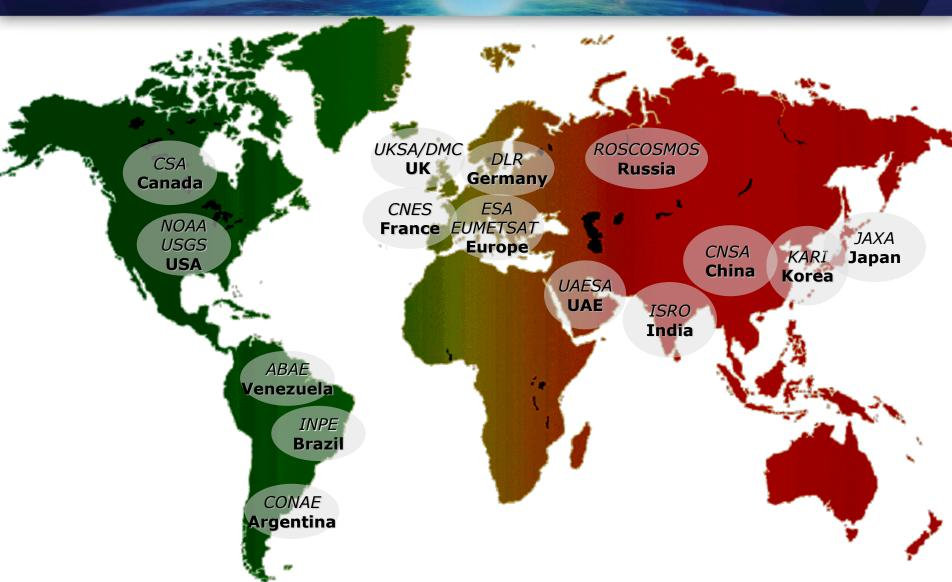




The Charter is available 24/7. When activated it executes priority tasking of numerous Earth-observing satellite missions in a rapid fashion and provides images and/or derived products.

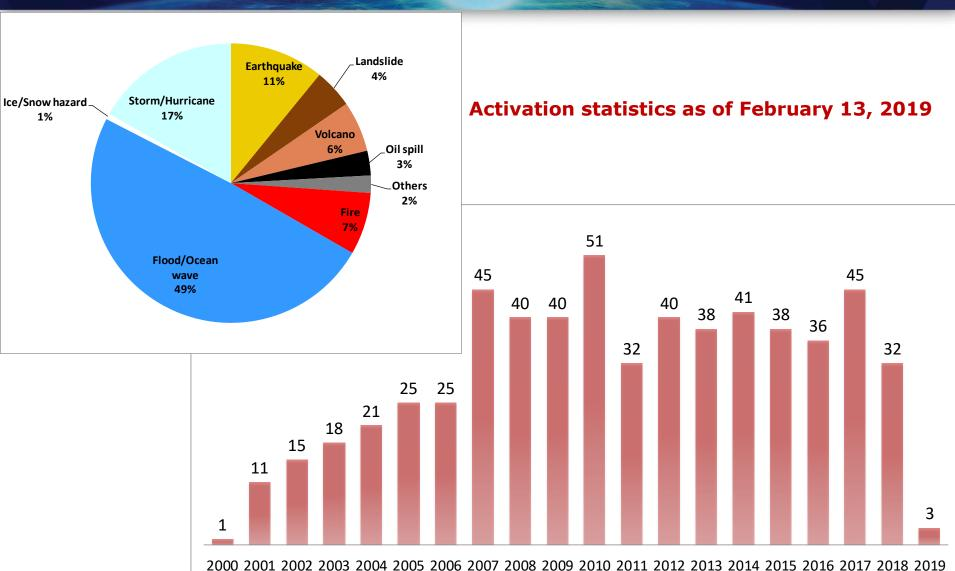


#### 2000 – 2019: Growth in Membership





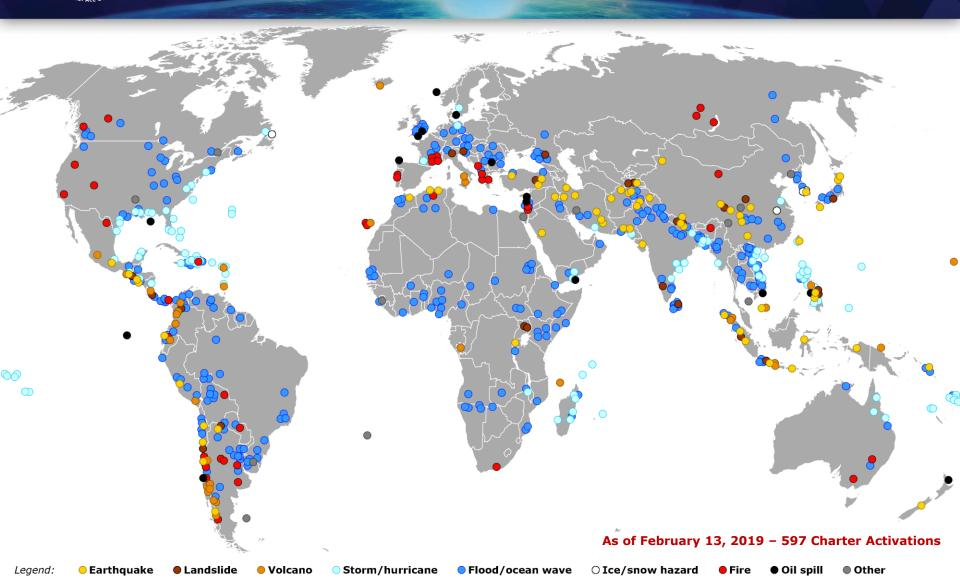
#### 2000 – 2019: Activation Statistics



# CHARTER SPACE & MADOR DE LA PRINCIPALITA DE LA PRIN

#### 2000 - 2019:

### Support to disaster response in more than 120 countries 597 activations as of today





#### Success in 2000 – 2019: Authorized Users in 65 countries





#### Success in 2000 – 2019: Additional Access Mechanisms



In addition, there are agreements with entities allowed to use/trigger the Charter in certain cases:

- UNOOSA
- UNITAR/UNOSAT
- ADRC (Sentinel Asia)
- EC-ERCC / Copernicus Emergency Management Service



### Universal Access (implemented since 2012)

#### Any national disaster management authority can become a Charter User!

#### The following conditions apply:

- The entity must be a national disaster management authority or its delegated agency in that country.
- It must have the capacity to download and use maps.
- It must be able to submit and pursue an activation request in English.

An official letter of the organisation and a filled Registration Form (<u>www.disasterscharter.org</u>) needs to be sent to the Executive Secretariat (<u>ExecutiveSecretariat@disasterscharter.org</u>).

Becoming an Authorized User does not happen from one day to the next, but involves an assessment by the Charter members as well as a training and simulation exercise.



### Universal Access Already 21 countries since 2012

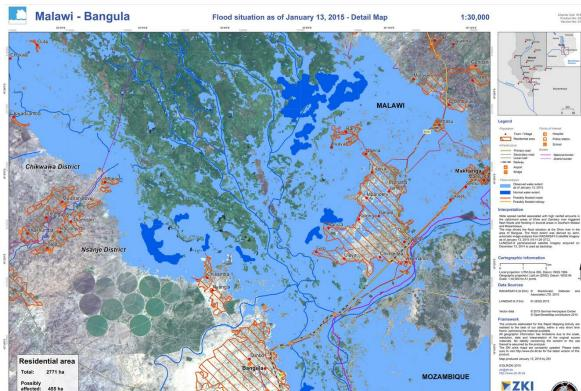




#### Example: Malawi

Malawi's Department of Disaster Management Affairs became an Authorized User in 2014.

It activated the Charter in 2015 due to major flooding impacting half of the country.





© Shiraaz Mohamed/AP

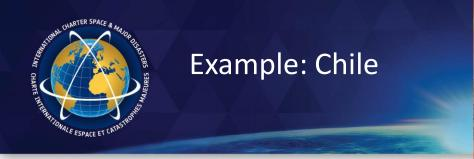


© UNICEF

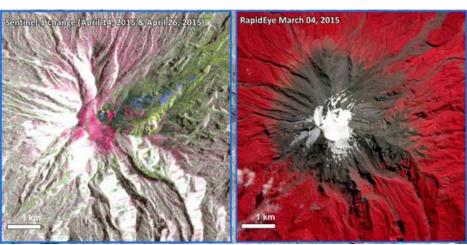




Left: map based on RADARSAT-2 and LANDSAT imagery



The National Emergency Office of Chile became an Authorized User in 2014. The Charter was activated in 2015 due to the eruption of Calbuco Volcano.



Left: Change Detection based on Sentinel-1 images of 14 and 26 April 2015

Center: RapidEye image of March 2015

Right: SPOT-6 image of 24 April 2015



Eruption of the Calbuco Volcano



April 24th, 2015 - 14:21 hs UTC International Charter Call ID 528







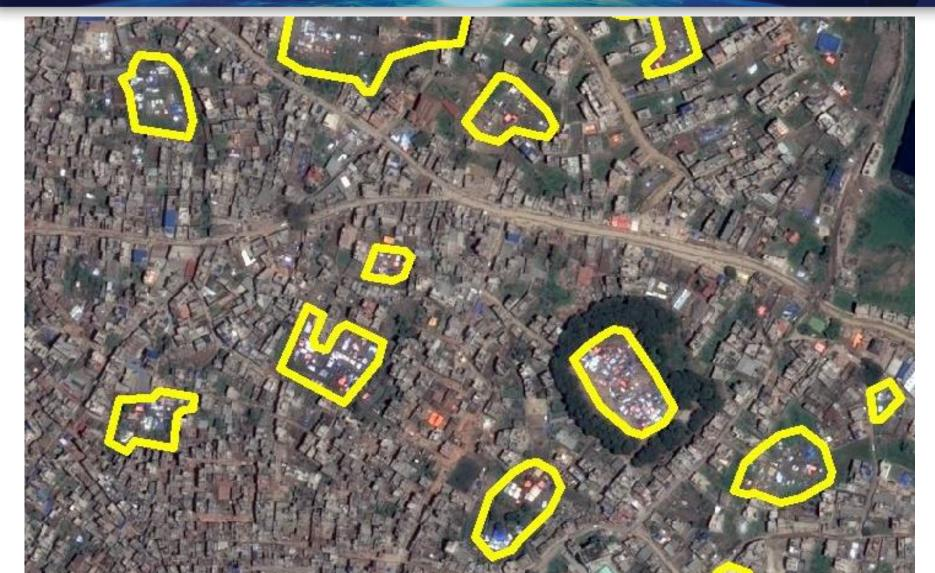
#### Example: interest of satellites images for identifying damages

### Information needed by the relief teams is available from the satellite images:

- Where is the population?
- Which building/housing are damaged (+ damages intensity)
- How much are the villages/towns affected?
- Is the population reachable by road?

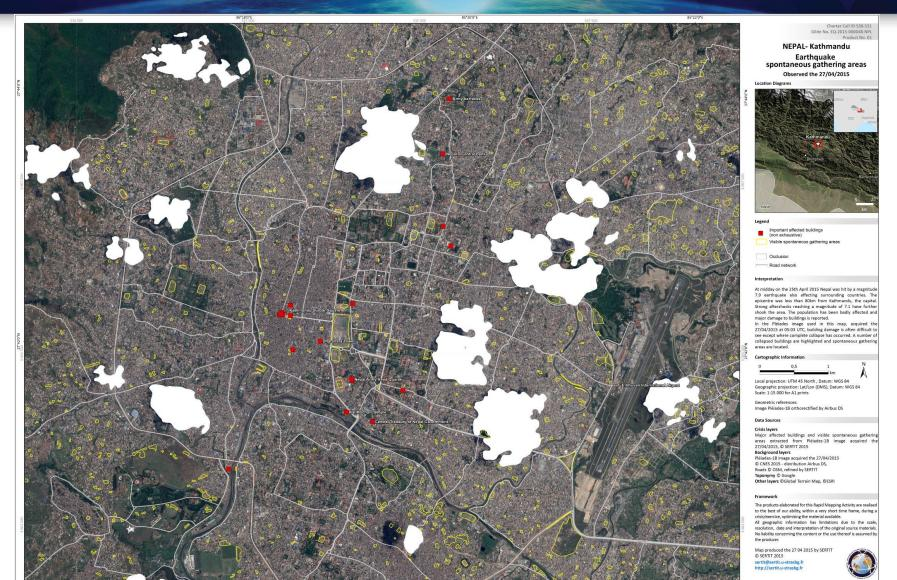


### Example: interest of satellites images for identifying earthquake damages Population gathering





### Example: interest of satellites images for identifying earthquake damages Population gathering





### Example: interest of satellites images for identifying earthquake damages Damaged housing





#### Example: interest of satellites images for identifying **Damaged housing** earthquake damages

#### DAMAGE ASSESSMENT OF SANKHU. KATHMANDU VALLEY, NEPAL

This map illustrates satellite-detected damage and Approximately 166 of these were destroyed, 97 destruction in the town of Sankhu, Kathmandu Valley, Nepal. Located northeast of Kathmandu city, This is a preliminary analysis and has not yet been Sankhu was significantly impacted by the 25 April validated in the field. Please send ground feedback 2015 earthquake in Nepal. Using satellite imagery to UNITAR / UNOSAT. acquired 27 April 2015 UNITAR / UNOSAT identified a total of 300 affected structures.

severely damaged, and 37 moderately damaged.

Production Date: 4/30/2015

Version 1.0

Activation Number EQ20150425NPL



- Destroyed Structure
- Severely Damaged Structure
- Moderately Damaged Structure

Secondary Road

Local / Urban Road

Imagery Date: 27 April 2015 Resolution: 50 cm Copyright DigitalGlobe, Inc. Source: USGS / HDDS Road Data: Google Map Maker / OSM / ESRI Other Data: USGS, UNCS, NASA, NGA Analysis : UNITAR / UNOSAT Production: UNITAR / UNOSAT Analysis conducted with ArcGIS v10.2

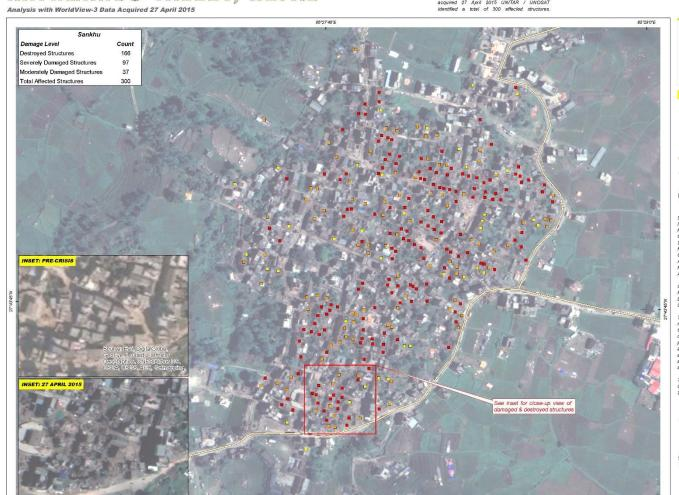
Coordinate System: WGS 1984 UTM Zone 45N Projection: Transverse Mercator Datum: WGS 1984

The depiction and use of boundaries, geographic names and related data shown here are not warranted to be error-free nor do they imply official endorsemen program of the United Nations Institute for Training and Research (UNITAR), providing satellite imagery and related geographic information, research and analysis to UN humanitarian and development agencies and their implementing partners

This work by UNITAR/UNOSAT is licensed under a ShareAlike 3.0 Unported License.

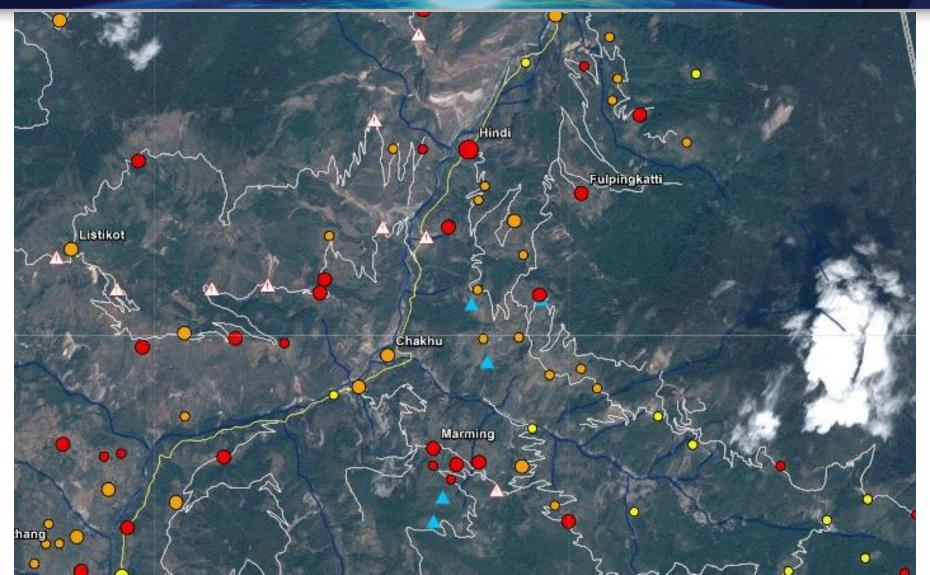






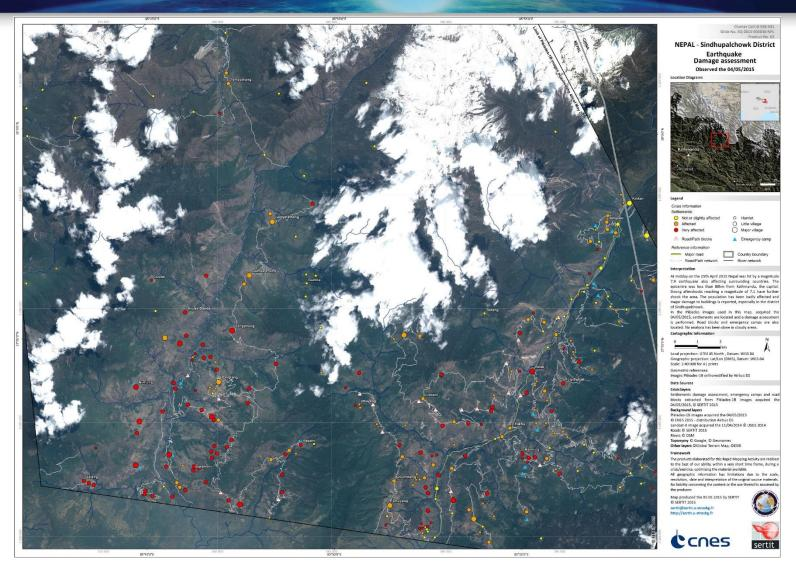


### Example: interest of satellites images for identifying earthquake damages Damaged villages



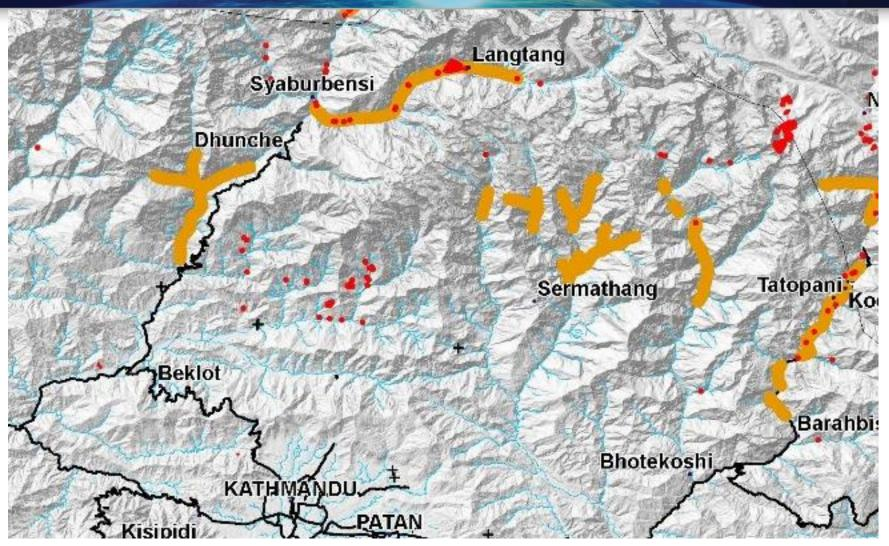


### Example: interest of satellites images for identifying earthquake damages Damaged villages



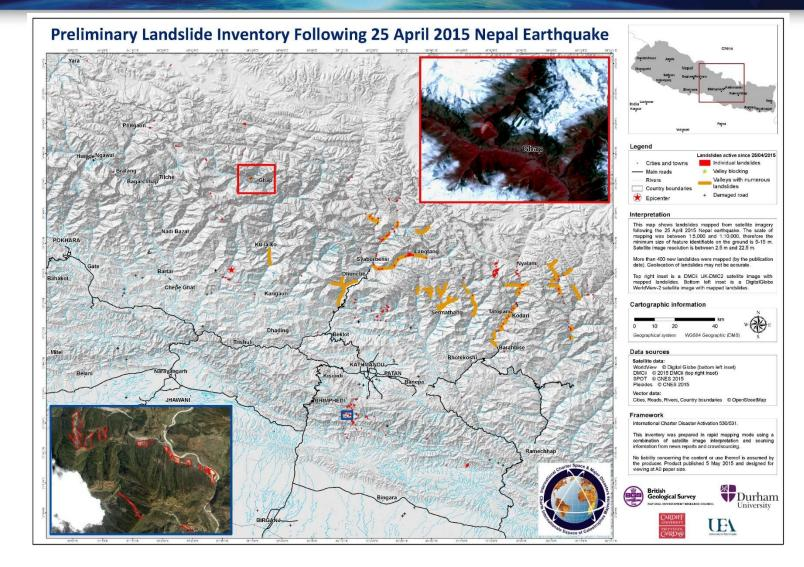


### Example: interest of satellites images for identifying earthquake damages Landslides





### Example: interest of satellites images for identifying earthquake damages Landslides





### Examples: Use of charter maps in the field Dam collapse in Brazil in January 2019





#### Conclusions / Societal benefit achieved by the Charter

- The International Charter Space and Major Disasters is a rush-mode mechanism supporting emergency response by providing quick access to satellite data and/or derived products.
- It is the intention of the Charter members to help save lives, property, infrastructure, and the environment in cases of major disasters worldwide in using space technologies.
- The Charter has grown much since 2000, covering almost 600 emergencies caused by disasters in more than 120 countries.
- Universal Access encourages disaster management authorities from all countries to become Authorised Users after training.
- The Charter encourages in-country capacities to act as "Project Managers" and "Value Adders" (producers of satellite-based maps)
- In fruitful collaboration with UNOOSA/UN-SPIDER, UNITAR/UNOSAT, Sentinel Asia, and the Copernicus Emergency Management Service, the Charter intends to help filling the gap between space-faring and space-emerging nations.



### Meet us today! C0431 2:00 - 3:00 pm

Find the Charter at

https://disasterscharter.org

https://twitter.com/disastersChart



























