Lena Halounová, ISPRS President

News from the International Society for Photogrammetry and Remote Sensing

from remote sensing





The Beginning

International Society for Photogrammetry (ISP)

Founded on July 4, 1910 in Vienna on the initiative of Prof. Eduard Doležal

Changed name to International Society for Photogrammetry and Remote Sensing (ISPRS)

Oldest international umbrella organisation in its field



Eduard Doležal, a professor for practical geometry at Vienna University of Technology



Technical Commissions (2022 – 26)

No.	Commission title	President / Vice-president
I	Sensor Systems	TANG Xinming (China) Antonio M. G. Tommaselli (Brazil)
П	Photogrammetry	Alper Yilmaz (USA) Jan Dirk Wegner (Switzerland)
III	Remote Sensing	Laurent Polidori (Brazil) Alessandra Gomes (Brazil)
IV	Spatial Information Science	Sisi Zlatanova (Australia) Maria Antonia Brovelli (Italy)
V	Education and Outreach	Gay Jane Perez (Philippines) Josefino Comiso (USA)

Remote Sensing — Working Groups




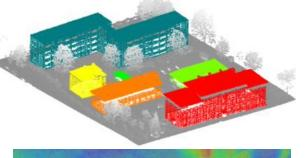
Satellite Missions and Constelations for RS


Microwave and InSAR Technology for Earth Observation

Multispectral, Hyperspectral and Thermal Sensors

LIDAR, Laser Altimetry and Integration



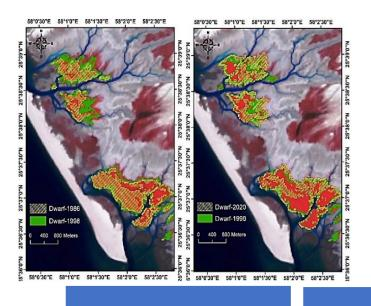




Orientation,
Calibration and
Validation of Sensors

Remote Sensing — Working Groups





Remote Sensing Data Processing and Understanding Spectral and Thermal Data Processing and Analytics



Remote Sensing of the Atmosphere

Landuse and Landcover Change Detection Remote Sensing for Agricultural and Natural Ecosystems

Remote Sensing of the Hydrosphere and Cryosphere

Geospatial
Environment and
Health Analytics

Disaster Management Remote Sensing and Inclusive
Development to
Leave No One Behind

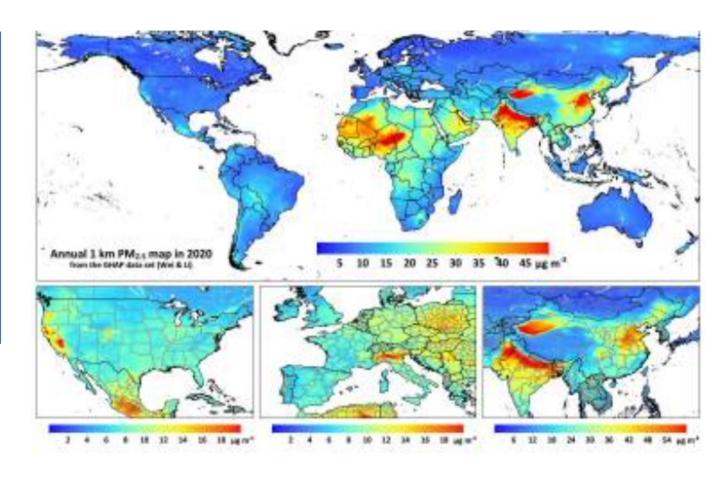
Global Mapping for SDGs

Openness in Geospatial Science and Remote Sensing

Remote Sensing - Working Group = Topic



Remote Sensing of the Atmosphere



Remote Sensing — Working Groups and Synergy



Disaster Management

Landuse and Landcover Change Detection

Remote Sensing
Data Processing
and Understanding

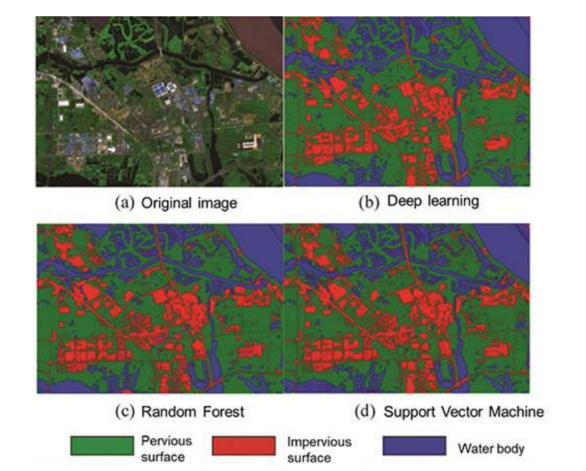
LEGEND LEGEND Reference Points Reference Points Maximum Flow Deptl Maximum Flow Depth Value (m) Value (m) LEGEND LEGEND Reference Points Reference Points Maximum Flow Depth Maximum Flow Deptl Value (m) Value (m) High(7.4)


And other Working Groups

Remote Sensing – Understanding = Education!!!!



Remote Sensing Data Processing and Understanding



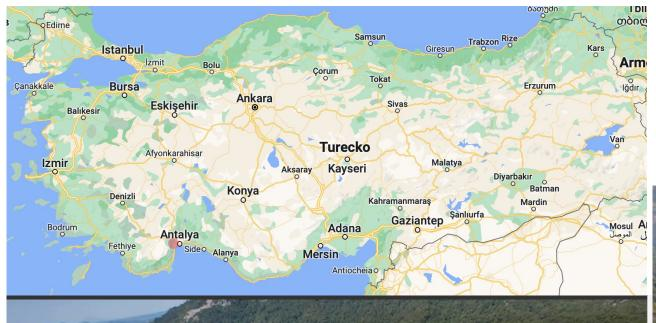




24 – 28 April 2023

International Symposium on Remote Sensing of Environment

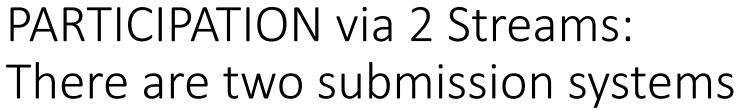




https://www.isrse39.com/











ABSTRACT SUBMISSION WITHOUT FULL PAPER

If you wish to submit an abstract for the ISRSE-39, but do not intend to prepare a full paper for publication, please follow these guidelines and upload your short abstract via the link below:

https://k2.digiabstract.com/isrse39/

ABSTRACT SUBMISSION WITH FULL PAPER

Abstract and full paper submissions will be handled electronically via the conference's ConfTool Website. These should be prepared according to the ISPRS guidelines. The ISPRS Archives are listed in the ISI Conference Proceedings Citation Index (CPCI) of the Web of Science, SCOPUS, the E/I Compendex, and the Directory of Open Access Journals (DOAJ). .

General Meeting Schedule



	0	th	er	Eν	en	ts
--	---	----	----	----	----	----

ISPRS Geospatial Week

RS Symposium

XXV Congress

2023	2023	2024		2026
April 24-27	September 2 – 7	March May 11-14	TC V, Iloilo,Philippines TC I, Beijing, China,	July 4 - 11
ISRSE Antalya, Turkey	Cairo, Egypt	June Oct 21-25 Nov 4-8	TC II, Las Vegas, USA, TC IV, Perth, Aus TC III Belém, Brazil,	Toronto, Canada

39th INTERNATIONAL SYMPOSIUM ON REMOTE SENSING OF ENVIRONMENT

LAST DAY FOR EARLY-BIRD REGISTRATION 18 January 2023











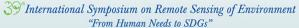





















Thank you for attention