Emergency Management Satellites and Application in China(2023)

National Disaster Reduction Center of China

01 Emergency Satellite Observation Constelliation

Major Disaster Response in 2023

03 International Disaster Response in 2023





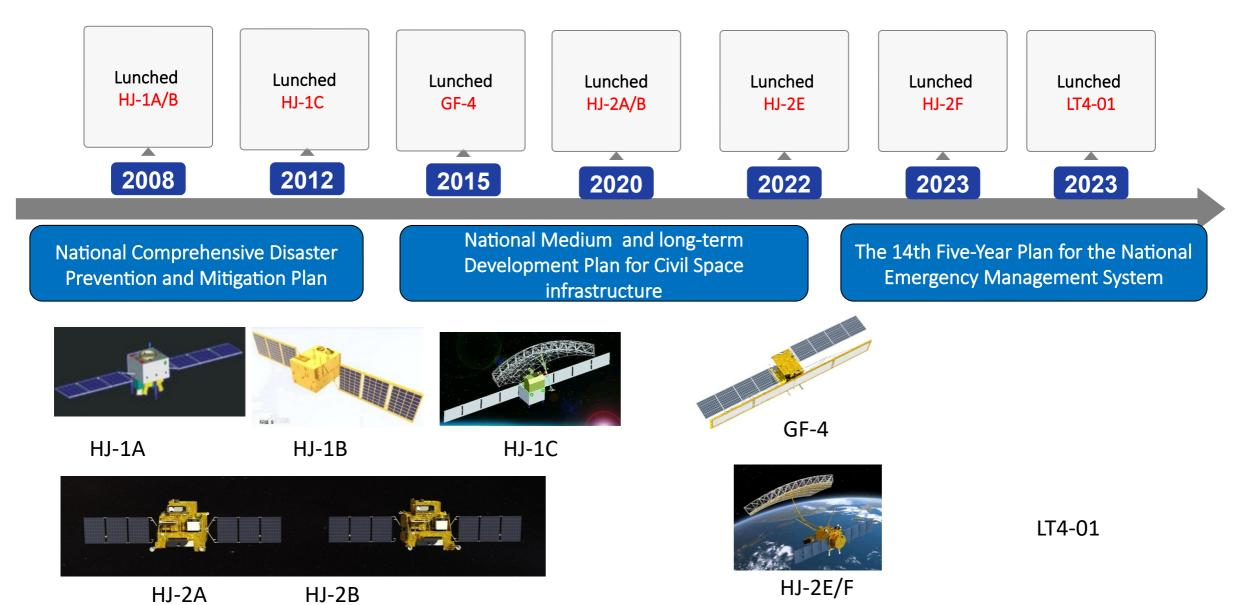
Emergency Satellite Observation Constellation

Substitution Emergency Satellite Observation Constellation

The "14th Five-Year (2021-2025) Plan for National Emergency Management System" was issued by the State Council in February 2022.

Establishing an Emergency Satellite Observation Constellation was one of its important way to strengthen the capacity of risk monitoring, early warning and emergency rescue, and to foster the modernization of the emergency management system and capacity.

Emergency Satellite Observation Constellation



Satellite HJ-2F



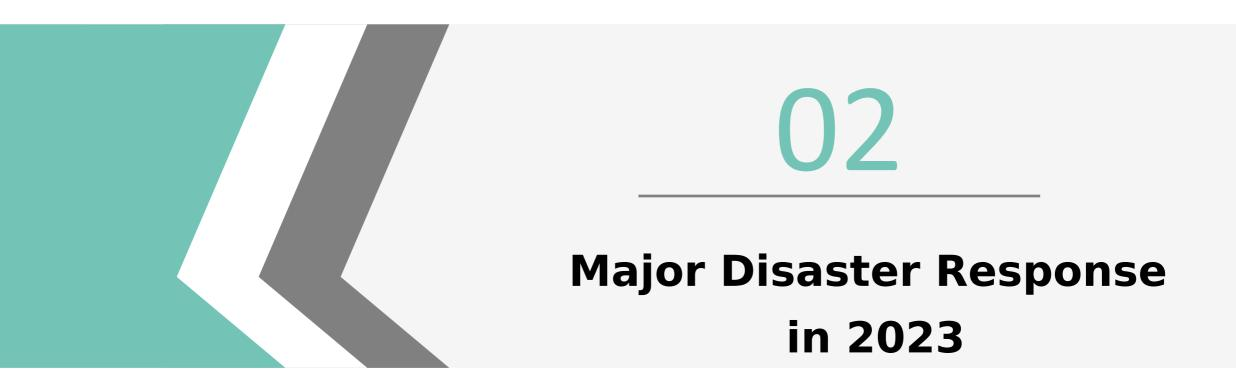
Launched: 8 Aug.2023 Payloads: S-band multi-polarization synthetic aperture radar(SAR). Status: On-orbit test Capacity: resolution5-meter or 25-meter for flood, landslide and other disaster monitoring under bad weather conditions such as insufficient light, clouds, rain and fog.

HJ-2E: same payloads with HJ-2F, launched in 2022

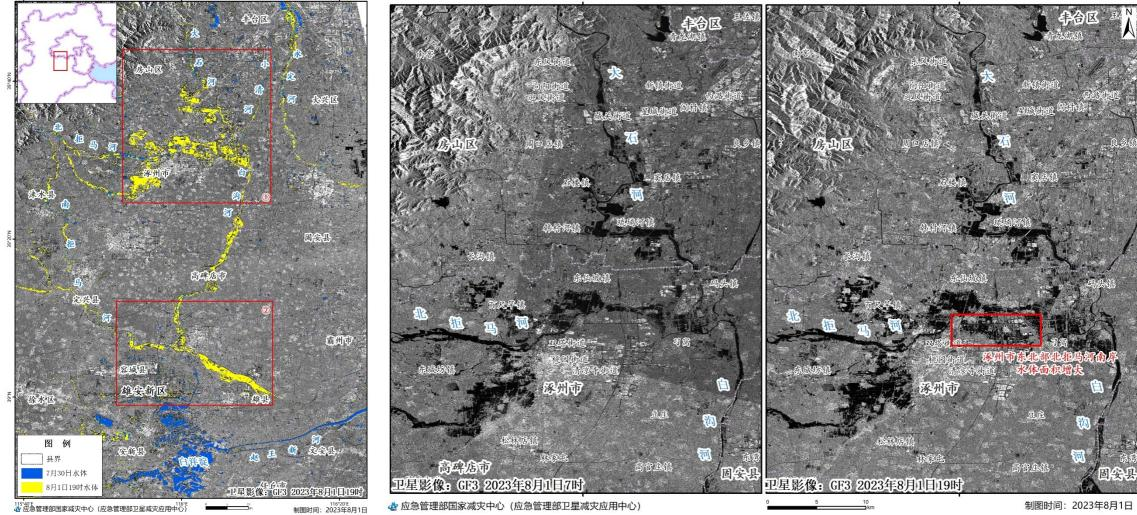
>>> Satellite LT4-01




Launched: 13 Aug.2023 Payloads: L-band multi-polarization synthetic aperture radar(SAR). Status: On-orbit test Capacity: Four application modes, flexible adjust observation, short revisit period and large imaging width.



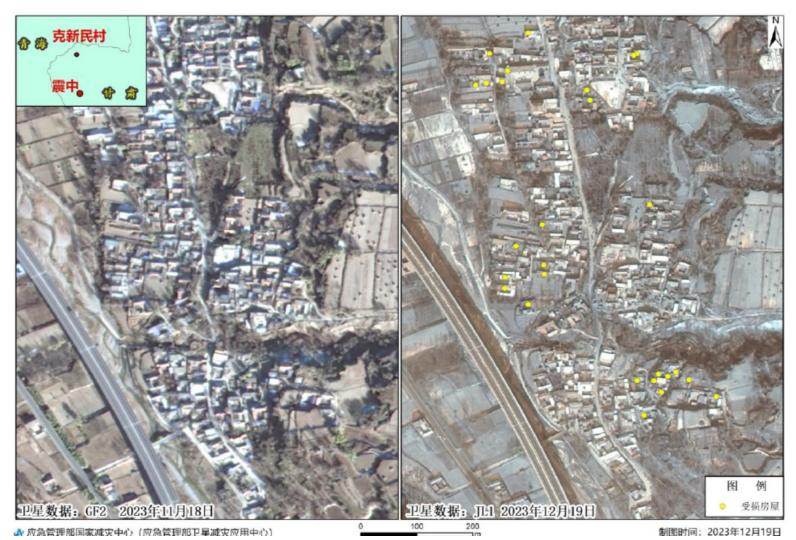
Typhoon DOKSURI and induced flood (July-August 2023)



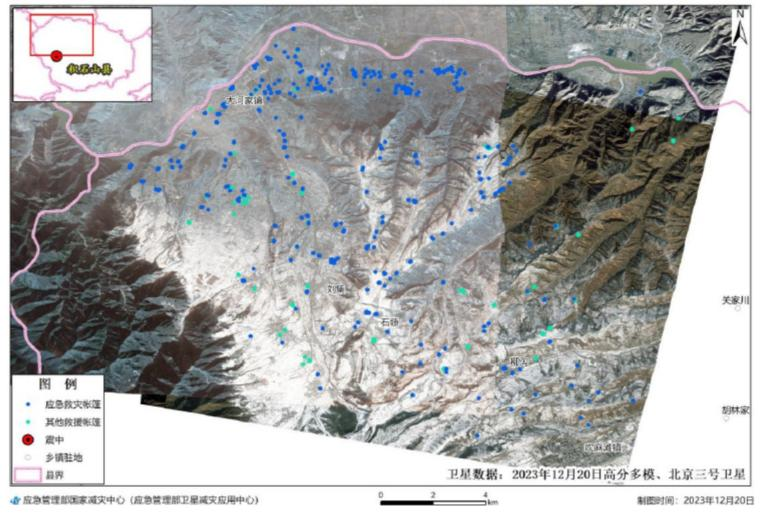
Typhoon DOKSURI and induced flood (July-August 2023)



Earthquake Jishishan County, Gansu Province (18 Dec, 2023)



Earthquake Jishishan County, Gansu Province (18 Dec, 2023)



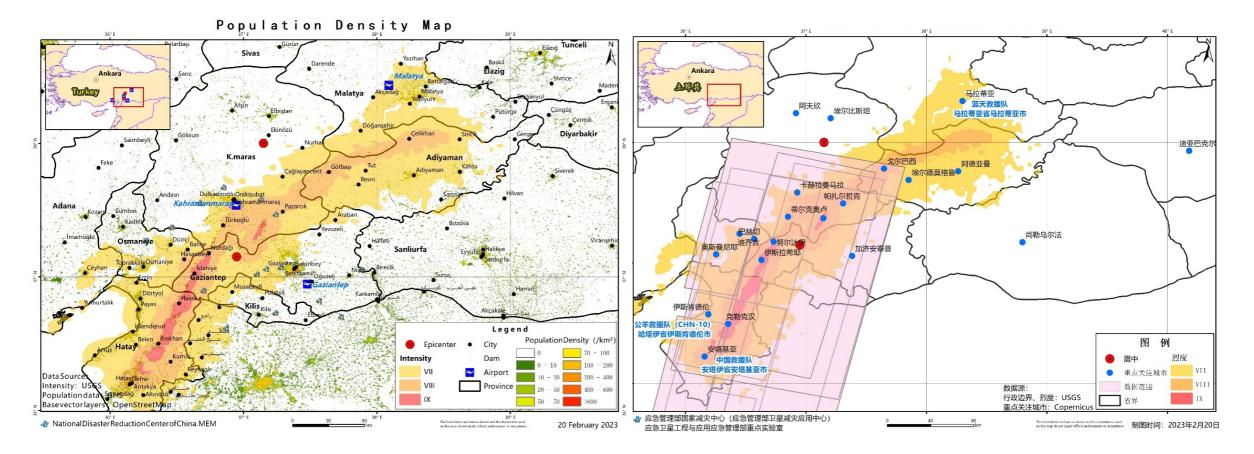




International Disaster Response in 2023

International Disaster Response in 2023

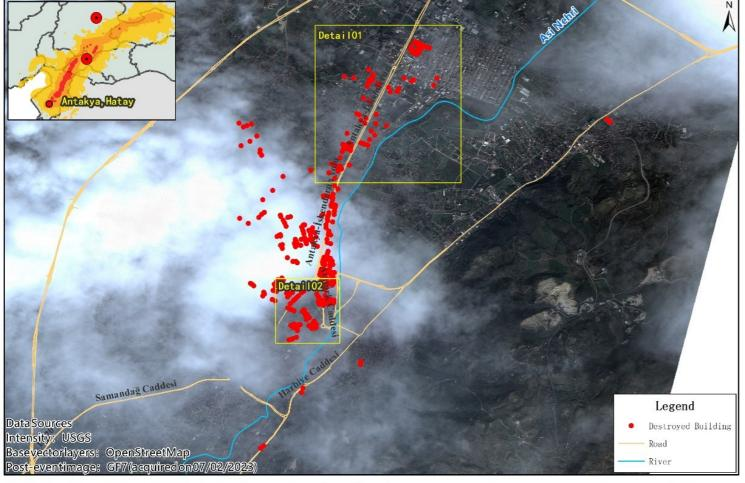
Earthquake in Türkiye (Feb 6, 2023)



Antakya, Hatay — — Detail01

>>> International Disaster Respo

Antakya——Republic of Türkiye

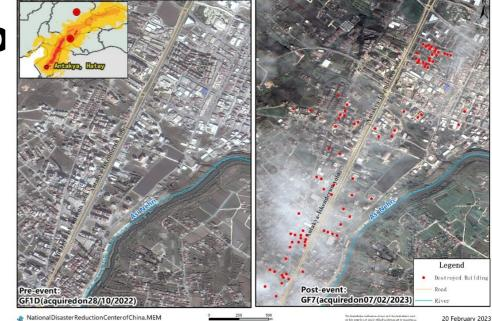


MationalDisasterReductionCenterofChina.MEM

0 0.5 1

The boundaries and normes drawn and the devinations used on this map do not imply official endorsement or acceptance.

20 February 2023



Antakya, Hatay — — Detail02



& National Disaster Reduction Center of China. MEM

100 200

20 February 2023

Thank you for your attention !

Liu Longfei : Ilfi@163.com