

Space

# Copernicus & COVID-19

#### The EU Earth observation initiatives

Directorate-General for Defense Industry and Space European Commission

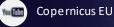
European Centre for Medium-Range Weather Forecats (ECMWF) European Space Agency (ESA)



Copernicus EU

Copernicus EU















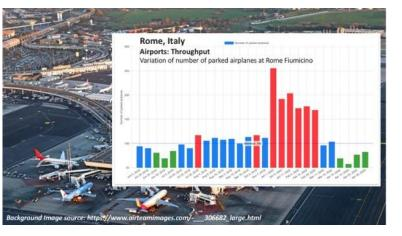
# **Rapid Action on COVID-19 and EO**

#### Objectives

- Provide public EO info on the state of European society and economy
- Using European EO: Copernicus Sentinels and Third Party Missions
- Leveraging on European companies capabilities and using AI powered latest platforms technology

#### **Focus areas**

- **Climate:** greenhouse gas concentrations
- **Environment**: air and water quality evolution
- **Economic** indicators: industry, shipping, construction, trade, traffic
- Agriculture: asparagus, red fruits etc.



ESA UNCLASSIFIED – For Official Use

European Space Agency



# **Achievements**



Single source of truth – EO data from Copernicus Sentinels and Third Party Missions Made in Europe, combining ESA expertise with European industrial skills and EO Platforms leveraging AI4EO Straightforward to use by non-technical users Informative for general public and decision makers Communicates the effects of the lockdown on the environment and the economy, observable from space Engaging public and community via the EuroDataCube contest



ESA UNCLASSIFIED - For Official Use

#### 



## **Achievements**

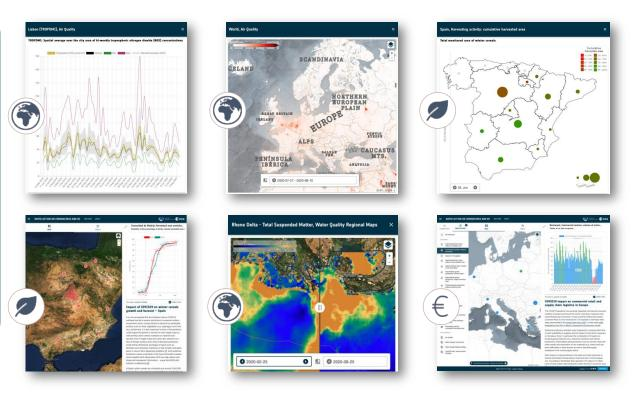


Showcases real examples of the pandemic's effects

in 200+ representative Areas of Interest across the EU\*

through 129 **Indicators\*** such as air and water quality, agricultural production, travel, manufacturing or trade.

From idea to launch in 2 months



race.esa.int

ESA UNCLASSIFIED - For Official Use

#### 





# **Next Steps**

#### **New Data**

Dashboard will be expanded with new data throughout the economic reboot

#### **Increased Coverage**

Coverage of additional Member States, provision of new indicators, and transfer to operations, building on success

**International Cooperation** 

The Dashboard is coordinated with international cooperation efforts

ESA UNCLASSIFIED - For Official Use

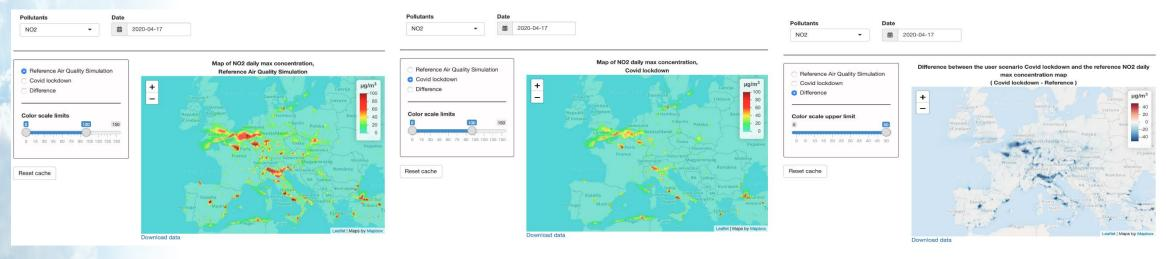


#### COPERNICUS ATMOSPHERE MONITORING SERVICE

Atmosphere Monitoring

- Dedicated EU Space webpage with initiatives launched by the Commission and its partners and members of the ecosystem is live : <u>www.euspace-programme.eu/coronavirus</u>
- Continued strong interest from international media/press

#### Recent addition: daily "COVID-19 emissions" scenario runs + advanced "Air Control toolbox"



What would be today's forecast of NO2 (PM10, PM2.5) under normal circumstances? What would be today's forecast of NO2 (PM10, PM2.5) with emissions changed because of COVID-19 related measures? What is the difference between the two?

Crude hypotheses at this stage: -60% for road traffic, -30% for industrial, +20% for residential, and no change for agricultural activities or maritime shipping as well as for natural sources. Powered by Ineris (France).





### CAMS IN ACTION : CAMS COVID-19 MINISITE

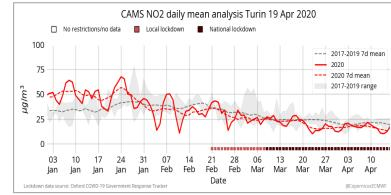
Atmosphere https://atmosphere.copernicus.eu/european-air-quality-information-support-covid-19-crisis

Maps and animations of the latest situation in Europe.

Forecast model estimate of reduction in air pollution is expected on a daily basis accounting for weather effects.



concentration ma



Air pollution across Europe compared to 2017-2019 and as a function of lockdown measures.

in NO2 CAMS Surface (12:30 UTC) and SSP Total Columns 2020

How consistent are surface and satellite measurements?

CAMS currently contributes to a number of epidemiological studies trying to evaluate the links between air pollution and COVID-19 (effects of long- and short-term exposure; fine particulate matter as a potential vector in air for the virus?...)

篇 2020-05-11

NO2

Reference Air Quality Simulation

Covid lockdowr
Difference

Color scale upper limi

Reset cache

CAMS regional air quality forecasts: Météo-France, Ineris (FR) CAMS COVID-19 scenario forecasts: Ineris (FR) CAMS website: ECMWF



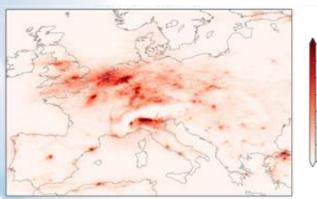


# CAMS IN ACTION : SENTINEL-5P, AIR QUALITY FROM SPACE

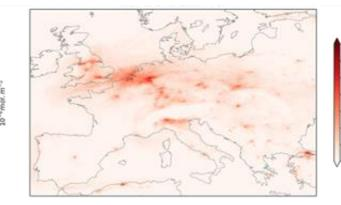
Atmosphere Monitoring

# NO<sub>2</sub> Total Column

Mid-March to mid-April 2019



#### Mid-March to mid-April 2020




S-5P is the 1<sup>st</sup> satellite to provide credible measurements of air quality.

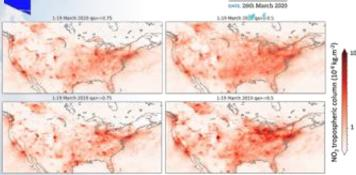
100

80 60

40



Flawed estimates of the effects of lockdown measures on air quality derived from satellite observations



CAMS also showed that erroneous use of S-5P data led to think that effect of restriction measures on US air quality were earlier and stronger than in reality.



S-5P NO<sub>2</sub> total column provision: ESA, KNMI (NL) S-5P NO<sub>2</sub> total column processing: ECMWF



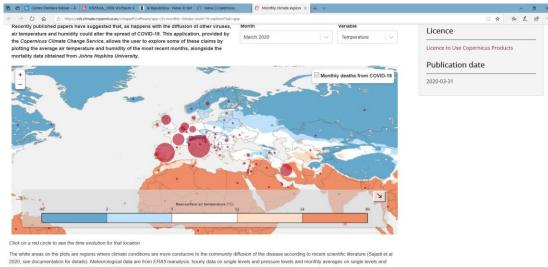


#### From the Copernicus Climate Change Service

### C3S helps health experts explore how temperature and humidity affect virus spread

https://climate.copernicus.eu/c3s-helps-health-experts-explore-how-temperature-andhumidity-affect-virus-spread

Recent research suggests that the spread of the new coronavirus (SARS-CoV-2) could be affected by temperature and humidity, so the C3S has worked with environmental software experts **<u>B-Open</u>** to develop an <u>application</u> that maps mortalities against temperature and humidity data. The application allows health authorities and epidemiology centres to explore the claims that temperature and humidity could affect the spread of coronavirus




#### are levels. For the upcoming months, the average values based on the climatology of the most recent 20 years, are presented

 COVID-19 related data are provided by Johns Honkins University Center for Systems Science and Engineering (JHU CSSE) and are available at the following GitHu repository 2. These are used in the application without any prior quality control by C3S.

. The designations employed and the presentation of material on the map do not imply the expression of any opinion whatsoever on the part of the European Union of



#### Earth Observation Training, Education, and Capacity Development Network



#### **Coordination Group for Meteorological Satellites**





CGMS

CEOS, version 1, 06/04/2021



# Thank you for your attention

Astrid-Christina.Koch@ec.europa.eu European Commission www.copernicus.eu



00

Space

Copernicus EU: b displayed. Copernicus <u>EU</u>

×

www.copernicus.eu

Copernicus EU