

Introduction to QZSS and applications

UNICG Workshop on GNSS January 19, 2021

Satoshi Kogure

National Space Policy Secretariat Cabinet Office, Government of Japan







- 1. QZSS Overview
 - System
 - Program schedule
- 2. Services and Performances
- 3. Future Expansion to 7SV constellation
- 4. Application demonstrations
- 5. Summary



1. QZSS Overview -System-



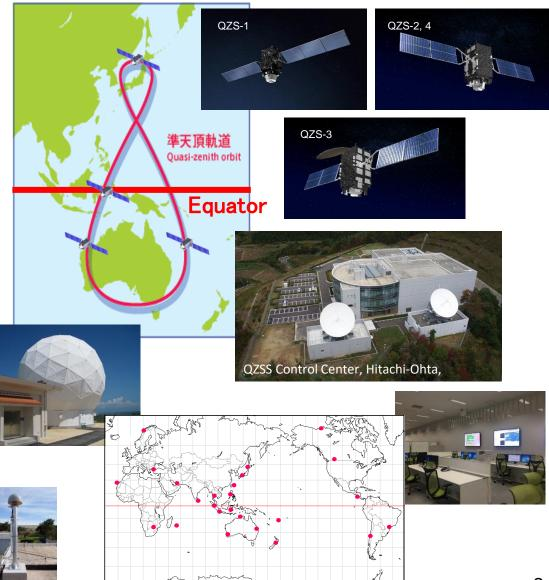
Constellation:

1 GEO Satellite, 127E3 QZO Satellite (IGSO)

Ground System

- 2 Master Control Stations
 - Hitachi-Ota and Kobe
- □ 7 Satellite TTC Stations
 - Located south-western islands
- Over 30 Monitor Stations around the world





1. QZSS Overview -Current Services-

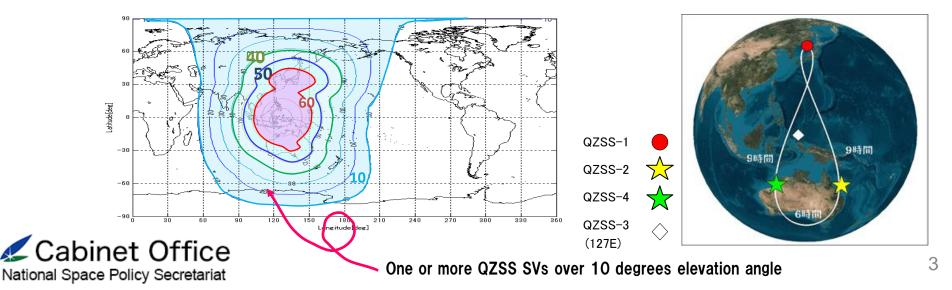


satellite

ozs

Functional Capabilities:

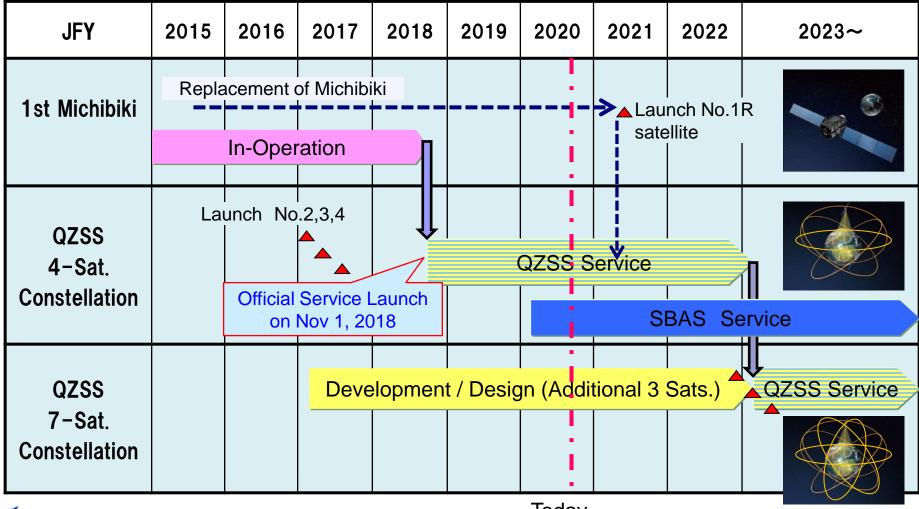
- □ GPS Complementary (Ranging signals)
- □ GNSS Augmentation (Error corrections)
- □ Messaging Service (Disaster relief, management)
- Coverage: Asia and Pacific region
 - Augmentation service covers only Japan
 - Experimental service provides error corrections in Asia Pacific region



1. QZSS Overview -Development Plan-



QZSS Program Schedule (latest)



Cabinet Office

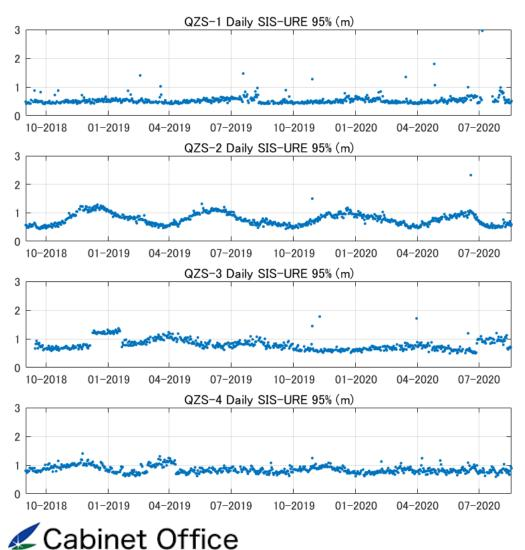
Today

2.QZSS Performance -PNT Service-



Performance(SIS Accuracy)

National Space Policy Secretariat



[Evaluation Period] 2018/09/01~ 2020/08/18

[Evaluation Results]

Specification: Less than 2.6 m (95%)

	Average	Best day	Worst day
QZS-1	0.55 m	0.41 m	4.61 m*
QZS-2	0.77 m	0.43 m	2.32 m ^{**}
QZS-3	0.79 m	0.49 m	1.77 m
QZS-4	0.85 m	0.60 m	5.11 m***

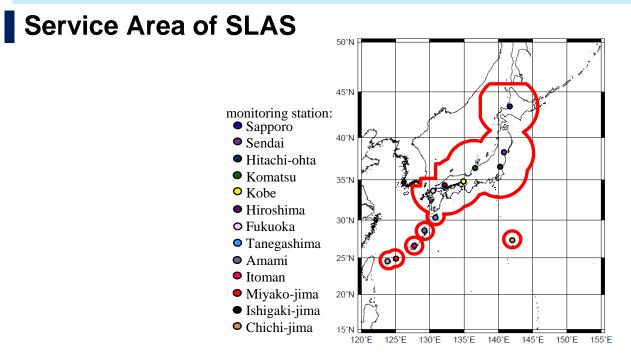
* Due to the anomaly of a onboard atomic clock

****** Interruption of navigation message upload on 2020/06/19 *******Interruption of navigation message upload on 2020/03/31

Improvement of the ranging accuracy of QZS-1 to 4 is now on going.

2.QZSS Performance -SLAS Service-





Service Area is the area surrounded by the red line. The left-axis is latitude, and lower-axis is longitude.

Accuracy of SLAS

positioning errorm(95%)		Domarka	
horizontal	vertical	Remarks	
≤ 1.0 m	≤ 2.0 m	EL mask : 10° User range error caused by user's receivers and user's situation : 0.87 m(95%)	



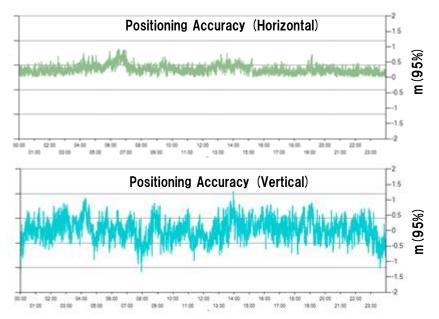
2.QZSS Performance -SLAS Service-



Recent Test results

 Using the GNSS-based control stations in GNSS Earth Observation Network System (GEONET) operated by Geospatial Information Authority of Japan as a rover.

- Evaluation period: 2018 May 10 (24 hours)
- Evaluation point: Gushikawa, Okinawa Pref.
- Signal subject to augmentation: GPS(L1-C/A),QZSS(L1-C/A)
- •The graph shows error figures by time transition, the table shows statistical figures.



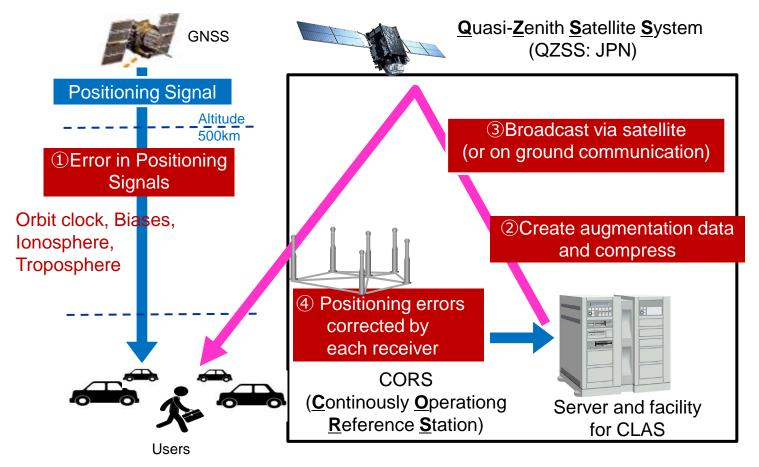
Positioning Accuracy	m (95%)
Horizontal	0.66
Vertical	0.88



2.QZSS Performance -CLAS Service-



Overview of CLAS (Centimeter Level Augmentation Service)



Specification on positioning accuracy

 $H \le 6.0 \text{ cm} (95\%), V \le 12.0 \text{ cm} (95\%) \text{ (Static)}$ $H \le 12.0 \text{ cm} (95\%), V \le 24.0 \text{ cm} (95\%) \text{ (Kinematic)}$

A Cabinet Office National Space Policy Secretariat

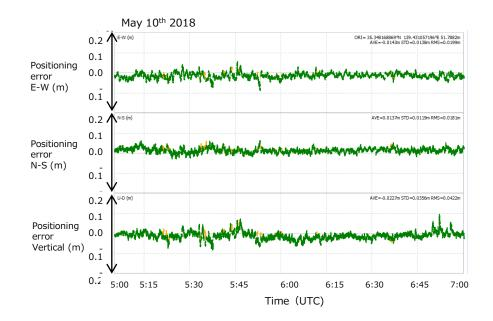
2.QZSS Performance -CLAS Service-



Recent Test results (mobile use)

- Evaluated from positioning results earned from a mobile vehicle mounting both general RTK and CLAS receivers in open-sky condition maneuver.
- Difference between CLAS positioning results and RTK positioning results are evaluated (defined as error figures)
- Error is evaluated by content (direction),

the graph shows error figures by time transition, the table shows statistical figures



Error content (Direction)	cm (rms)	
East-West	2.0	
North-South	1.8	
Vertical	4.2	





Service Requirement for future 7SV constellation (1/2)

- 1. Position, Navigation and Timing (PNT) services
 - Open service with Navigation Message Authentication(NMA)
 - Step by step approach to improve performance, as new observables, ranging measurements with using Inter Satellite Ranging (ISR) as well as two-way ranging system, are to be applied.
 - Final goal of SIS-URE specification is 30 cm (95% probability)

Phase (Year)	SIS-URE(95%)*	Note
2023-2026	2.6m	Only L-band observables collected at monitoring sites.
2027-2035	1.0m	After JAXA's validations for new POD engine with ISR and two-way ranging between SV and ground TTC station
2036-	0.3m	After all 7 SVs will have ISR and two-way ranging on board equipment

*: Average of 7SVs

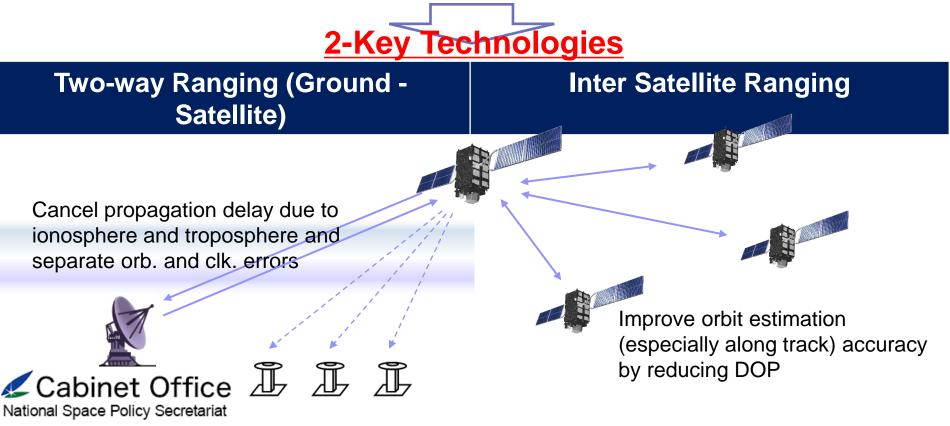
• Authorized service (Encrypted signals for authorized users) is under investigation.





R&D for 7SV QZSS – additional observables for precise POD and integrity monitoring on board

- Technical goals to improve accuracy, availability, integrity:
 - Improving orbit and clock estimation accuracy by adding new observation data
 - Improving availability by robust satellite system design
 - Enhancing integrity by monitoring L-band signal on orbit





Service Requirement for future 7SV constellation (2/2)

2. <u>Augmentation services</u>

- Both existing services, Sub meter Level Augmentation Service (SLAS) and Centi-meter Level Augmentation Service (CLAS) are to be provided in domestic area via current four SVs with same specifications.
- MADOCA based PPP augmentation service will cover Asia Pacific region.

3. <u>Messaging services</u>

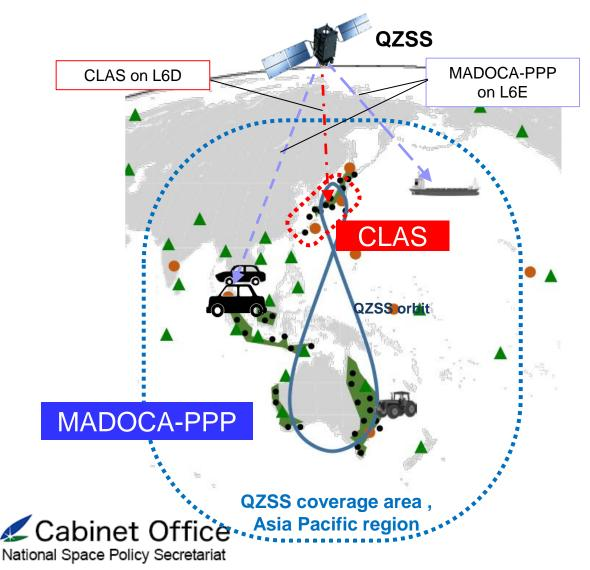
- Disaster and Crisis management Report (DCR) service, a kind of Early Warning Service (EWS) will be expanded to Asia Pacific region.
 - Common format is now being investigated with EC and other providers under ICG correspondence group.

High accuracy augmentation (MADOCA-PPP) and Early Warning Service into wider area in Asia Pacific region will be operational after 2023





Domestic Service and Wide Area Service for carrier phase positioning



:region

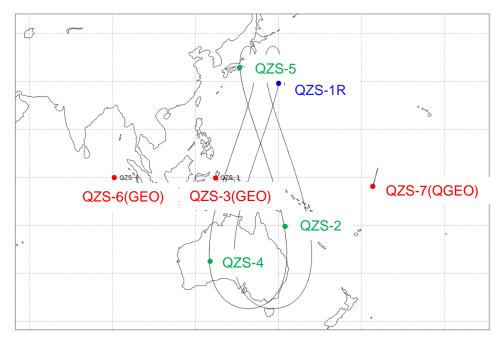
- CLAS (Centimeter Level Augmentation Service) is being provided via L6D signal.
- Employs the dense GNSS CORS in service area.
- CLAS for Japanese territory started in 2018.

:region

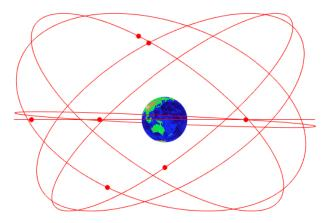
- Experimental augmentation on PPP with MADOCA has been provided via L6E signal on QZS-2/3/4.
- MADOCA: Multi-GNSS Advanced Demonstration tool for Orbit and Clock Analysis is a precise POD engine developed by JAXA.
- Operational service will start around 2023 at the latest with same Compact SSR format as CLAS



QZSS Constellation Design



7-QZSS Ground Track



Orbit	SV	Center Longi. (deg.)
GEO(2-sats)	QZS-3, 6	127E, 90.5E
QZO(4-sats)	QZS-1R, QZS-2, 4, 5	148E(nom) 139E(nom)
QGEO(1-sat)	QZS-7	185E(nom)

*QGEO: Quasi Geostationary Earth Orbit (i>1deg, e=0.008)



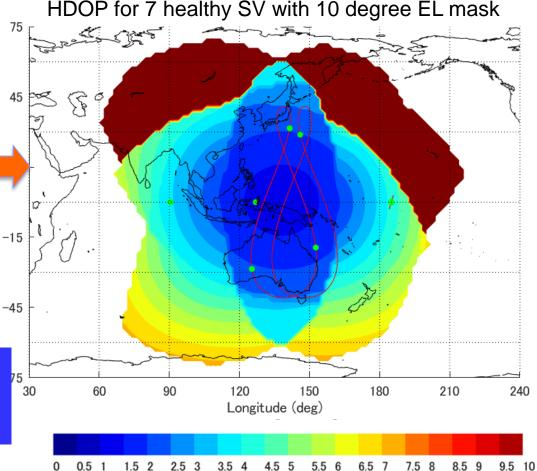


- The highest priority is to provide good geometry (HDOP).
 - Japan and surrounding area should have good HDOP, less than 2.6 on 95 percentile.
- SBAS user requirements on the number of GSO satellites is satisfied.
 - More than 2 GSO SV for LPV service to be provided by Japanese Civil Aviation Bureau

4 IGSO + 2 GSO +1 QGSO* constellation will be completed around 2023

> *: QGSO Quasi-Geo Synchronous Orbit 0 0.5 1 Geosynchronous orbit with small eccentricity and inclination

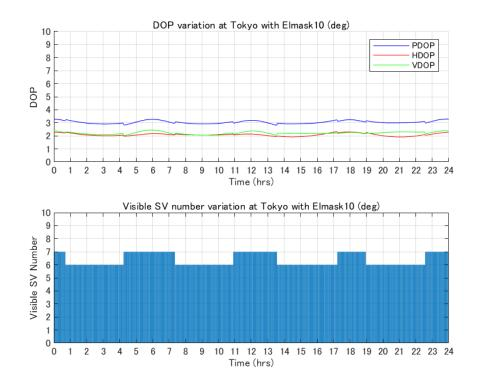


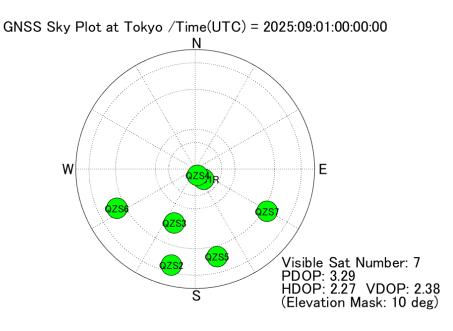






Visibility in Tokyo



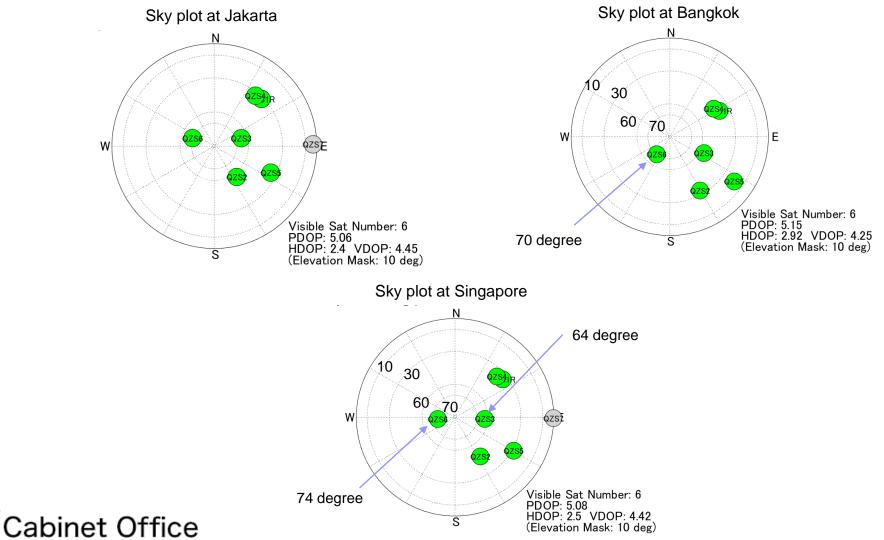






Visibility in other Asian cities

National Space Policy Secretariat





Latest status

- The procurement process for QZS-5, 6, and 7 has started in the end of March, 2019.
- Update of ground control segment will follow soon.

Further challenges for future expansion

- Reliability, availability improvement for whole total system
 - Long-term replacement plan
 - Back-up satellites, less ground infrastructure for system resilience improvement
- Sustainable system architecture
 - further reductions satellite weight, size and cost, and more effective ground control segment
- Alternative PNT



4. Applications demonstrations



Autonomous driving



Smart Agriculture



Autonomous sailing



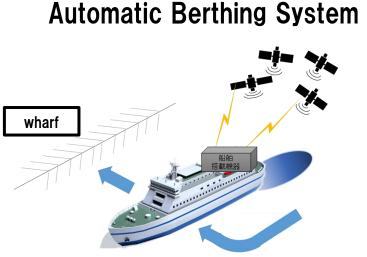
Drone logistics





4. Applications demonstrations





http://www.mlit.go.jp/common/001215815.pdf

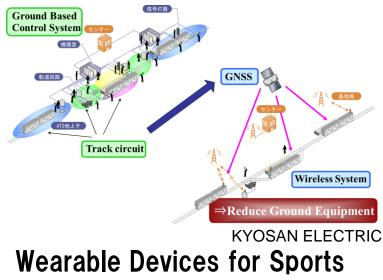
Construction in the ocean





TOA Corporation

Simplification of Rail Traffic Management System





MASA

Available Receiver, chipset for QZSS use





Most of smart phone can track QZSS

Cabinet Office National Space Policy Secretariat

Multi-GNSS Asia



Multi-GNSS Asia is an international community led by Japanese initiative which promotes multi GNSS in the Asia and Oceania regions and encourages GNSS service providers and user communities to develop new applications and businesses. The MGA also works together with the communities in Asia and Oceania regions in achieving SDGs through technical support on GNSS via seminars for policy makers, capacity building and more.





https://www.multignssasia.com/

MGA - Enhancing online activities and networking



RPD (Rapid Prototype Developing) Challenege is a program for young professionals and students. It is an idea conpetition with actual H/W, S/W design, development and demonstration.















5. Summary



- QZSS is Japanese regional navigation satellite system to improve not only GNSS availability but also accuracy and reliability
 - 4 satellite constellation: Three IGSO and one GEO satellites
 - Providing PNT, augmentation and messaging services
- On Nov 1st 2018, Japanese Government officially launched QZSS service.
 - The service performance has satisfied with the specifications.
 - Application demonstrations were conducted.
- Future expansion to 7 satellite constellation
 - Started procurement process for additional 3 satellites
 - An IGSO, a GSO and a QGSO satellite will be added to the existing constellation
 - Service requirements were established
 - Cover Asia Oceania region for PNT services
 - <u>Extension of High accuracy augmentation (MADOCA-PPP) and Early Warning</u> Service into AP region is being operational services







Thank you for your attention!

For more information, please visit our web site https://qzss.go.jp/en/