

SPACE-BASED POSITIONING NAVIGATION & TIMING

NATIONAL COORDINATION OFFICE

U.S. Space-Based Positioning, Navigation and Timing (PNT) Status and Policy Update

ICG16 10 October 2022

Harold W. Martin III Director National Coordination Office



GPS Status





37 Satellites • 31 Set Healthy Baseline Constellation: 24 Satellites

Satellite Block	Quantity	Average Age (yrs)	Oldest
GPS IIR	12 (5*)	20.7	25.1
GPS IIR-M	8 (1*)	14.9	16.9
GPS IIF	12	8.6	12.3
GPS III	5	2.4	3.7

*Not set healthy

As of 27 Aug 22

GPS Signal in Space (SIS) Performance

Week ending on 3 Sept 22

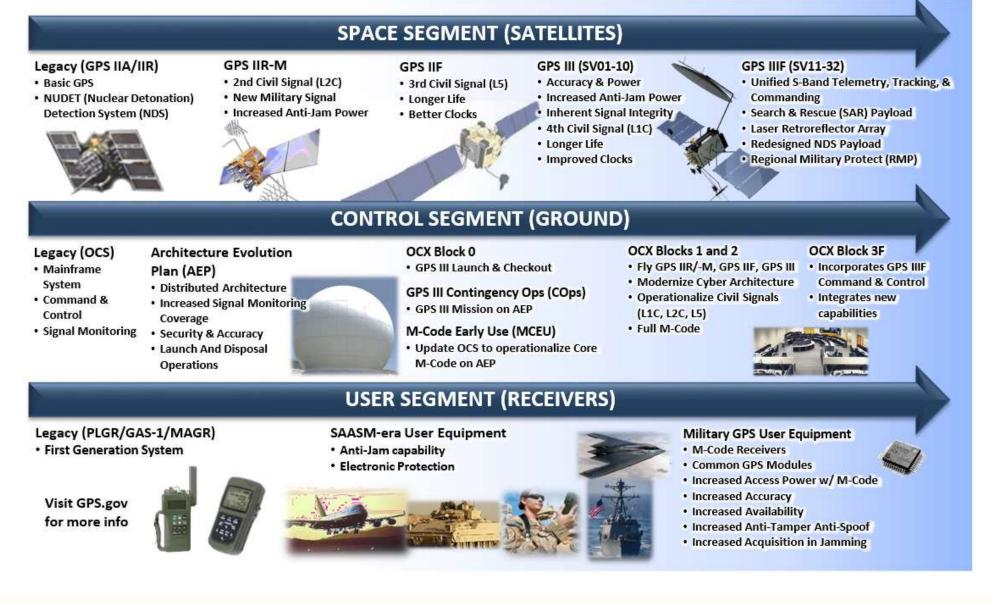
Average URE*	Best Day URE	Worst Day URE	
49.1 cm	31.5 cm (20 Apr 21)	64.8 cm (20 May 22)	

*All User Range Errors (UREs) are Root Mean Square values

X

GPS Modernization

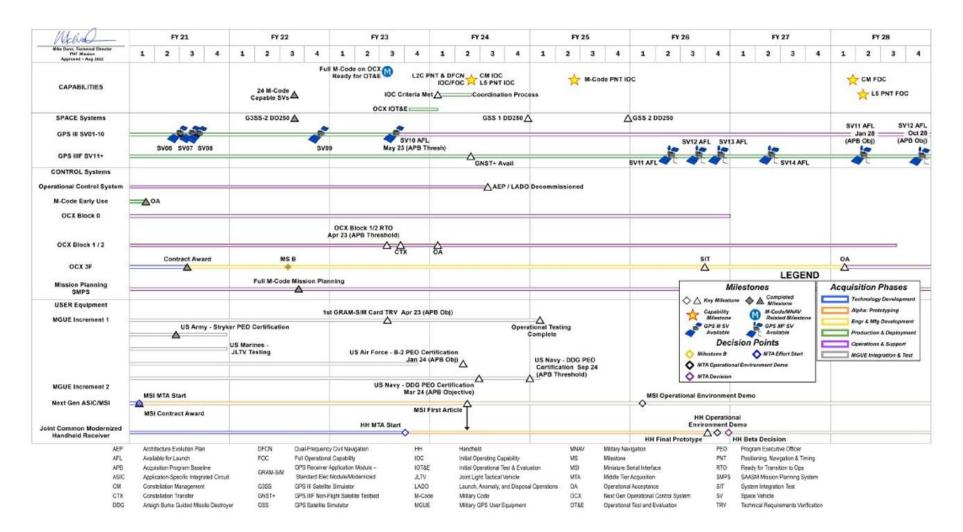








GPS Roadmap

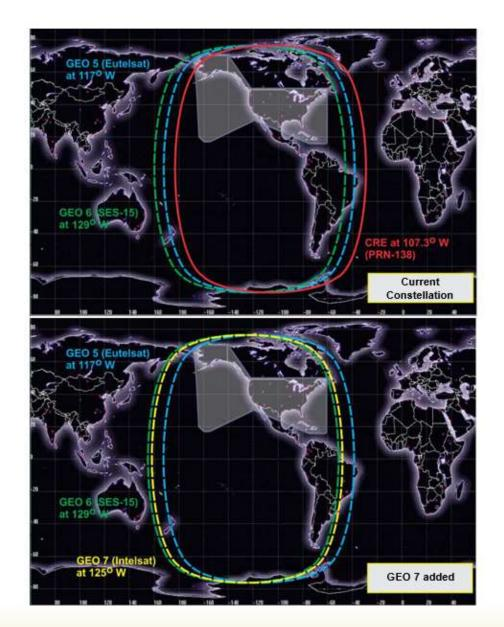


X

UNCLASSIFIED WAAS Status 1



- GEO 5 (Eutelsat 117WB)
 Operational March
 2018
- GEO 6 (SES-15) -Operational July 2019
- GEO 7 (Intelsat G-30) Operational April 2022
- GEO 7 Integration (integration of ground segment with the GEO) occurred in June 22





WAAS Status 2





 As of Sept 2022 there are currently 1,612 ILS procedures while WAAS has 4,825 LPV/LP procedures published Most of the airports throughout the National Airspace System contain WAAS Procedures

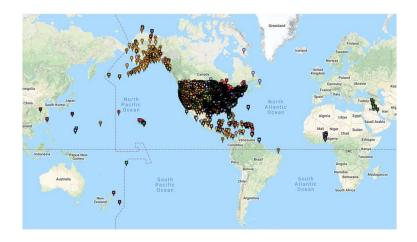






NOAA CORS Network (NCN)

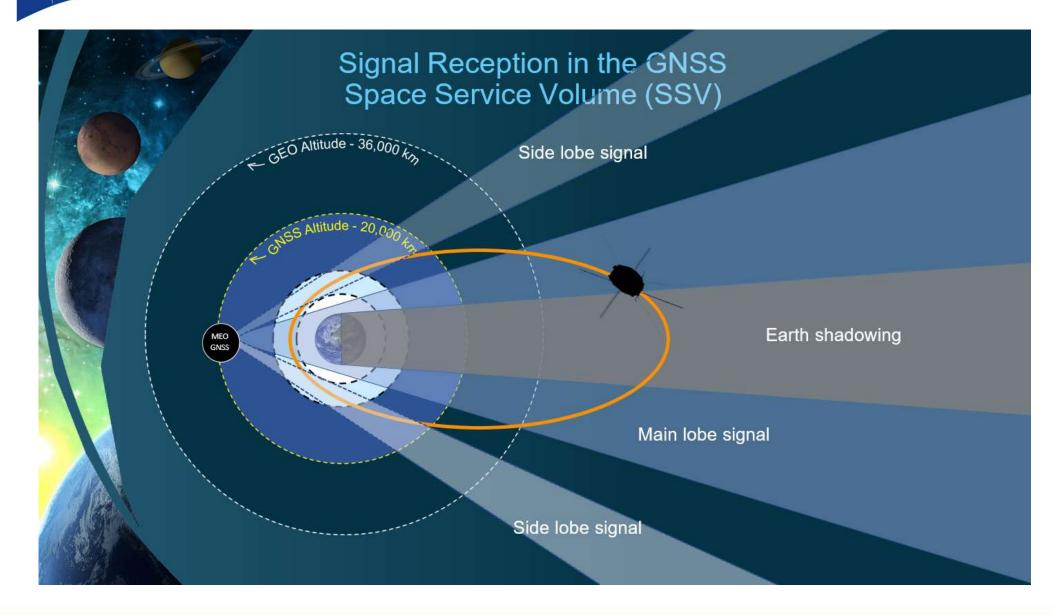
- 1,887 Continuously Operating GNSS Reference Stations
 - 239 government, academic & private partners
 - Managed by National Geodetic Survey
 - Provides GNSS data supporting National Spatial Reference System, high precision 3D positioning, meteorology, space weather, other geophysical applications
- Installing multiple GNSS stations and InSAR corner reflectors at each NRAO VLBA radio telescope
 - In collaboration with National Geospatial-Intelligence Agency
 - Will greatly improve ties between space geodetic techniques
 - Critical for defining terrestrial reference frame and tracking Earth's center of mass





GPS SSV







NASA Cislunar






Lunar Surface Operations, Robotic Prospecting,& Human Exploration



Earth, Astrophysics, & Solar Science Observations



Human-tended Lunar Vicinity Vehicles (Gateway)



Satellite Servicing



Robotic Lunar Orbiters, Resource & Science Sentinels



Lunar Exploration Infrastructure

Agriculture

- Optimized placement of crop rows, seeds, and nutrients
- Plant-specific applications of water, fertilizer, pesticides, herbicides
- Greater crop yields, profit margins
- Environmental benefits
- Enhanced monitoring of crop yields and soil fertility
- Automated, 24-hour operations using lighter equipment, less fuel, less labor



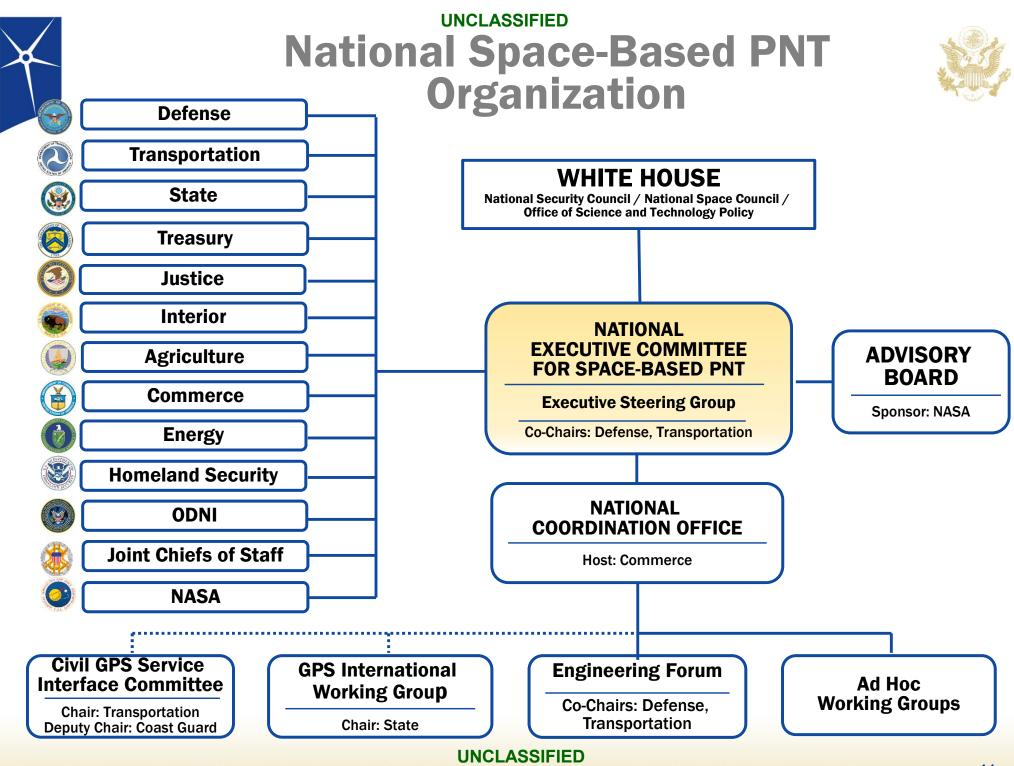
ICLASSIFIED











NATIONAL COORDINATION OFFICE FOR SPACE-BASED POSITIONING, NAVIGATION & TIMING

U.S. Policy

The goal of [SPD-7] is to maintain United States leadership in the service provision, and responsible use of global navigation satellite systems (GNSS), including GPS and foreign systems.

- Provide continuous, worldwide service free of direct user fees
- Encourage compatibility and interoperability with like-minded nations, promote transparency in civil service provisioning and enable market access for the United States industry
- Operate and maintain constellation to satisfy civil and national security needs and equip and train for the responsible use of GPS
 - Foreign PNT services may augment and strengthen the resiliency of GPS; however, the US Government does not assure the reliability or authenticity of foreign PNT services
- Invest in domestic capabilities and support international activities to detect, mitigate and increase resiliency to harmful interference
- Improve the cybersecurity of GPS, its augmentations, and United States Government-owned GPS-enabled devices, and foster private sector adoption of cyber-secure GPS-enabled systems







Updates and replaces U.S. Space-Based PNT Policy of 2004

- Increased focus on protecting GPS and denying hostile use
- Incorporated principles of Responsible Use of GPS in Executive Order (EO) 13905
- Consistent guidance across the PNT policy ecosystem: SPD-7, SPD-5, EO 13905, National Space Policy
- Expanded EXCOM Membership
 - Added Departments of Treasury, Justice, Energy, and the Office of the Director of National Intelligence
- New direction: Protect the spectrum environment that is currently used by GPS and its augmentations

SPD-7 Cont.



Describes EXCOM structure and tasks

- The EXCOM is the interagency body responsible for guiding and preserving whole-of-government interests in the provision of space-based PNT services, augmentations, and space-based alternatives
- The EXCOM shall make recommendations on sustainment, modernization, and policy matters regarding the United States space-based PNT services to its member agencies and the President (through the Executive Office of the President (EOP)
- Ensure that national security, homeland security, and civil requirements receive full and appropriate consideration in the decision-making process
- Review PNT spectrum management and protection issues in coordination with the Department of Commerce
 UNCLASSIFIED

NATIONAL EXECUTIVE COMMITTEE FOR SPACE-BASED POSITIONING, NAVIGATION & TIMING





Spectrum Protection: Background

- FY21 NDAA chartered National Academy of Sciences, Engineering, and Medicine (NASEM) technical review of FCC order 2021
- NASEM issued notice on 16 Aug 2022 that it would release the report on 9 Sep 2022
- NASEM released a Study report on 9 Sep 2022
- National Telecommunications and Information Administration (NTIA) issued a press release on NASEM Study 9 Sep 2022
- The Department of Defense (DoD) issued a press release on NASEM Study 9 Sep 2022
- EXCOM issued a statement on NASEM Study 9 Sep 2022







September 9, 2022

The National Space-Based Positioning, Navigation, and Timing Executive Committee (EXCOM) appreciate the study by the National Academies of Science, Engineering and Medicine (NASEM) committee on the important topic of interference to GPS capabilities, including those critical to national, homeland, and economic security.

The EXCOM, co-chaired by the Deputy Secretaries of the Departments of Defense (DoD) and Transportation (DOT), and with membership from over a dozen Departments and Agencies, supports the stated National Policy goal to protect the spectrum environment that GPS currently uses and its augmentations, including critical systems for Federal Government, the men and women of our Military Services, the economy, scientific advancements, and U.S. Critical Infrastructure.



EXCOM Statement on NASEM Study Slide 2 of 2



The EXCOM agrees with the statements by DoD and the NTIA about the NASEM study.

The EXCOM will review this lengthy study more carefully but agrees with the statements that our Nation requires a solution that ensures continued operations of critical systems. The study confirms that the GPS interference testing approach used by DoD and DOT, base the d on the signal-to-noise ratio, is more comprehensive and informative when done properly. In addition, the EXCOM agrees with NASEM's assessment that the proposed mitigation and replacement measures are impractical, cost prohibitive, and possibly ineffective.

The EXCOM looks forward to continuing to work with Departments and Agencies across America on this complex and important issue.

UNCLASSIFIED WWW.GPS.gov



