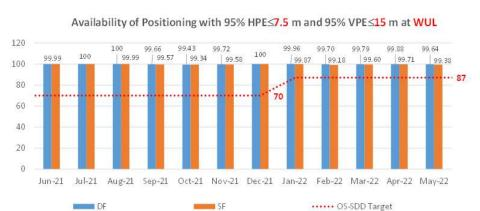




Accuracy Availability [%]

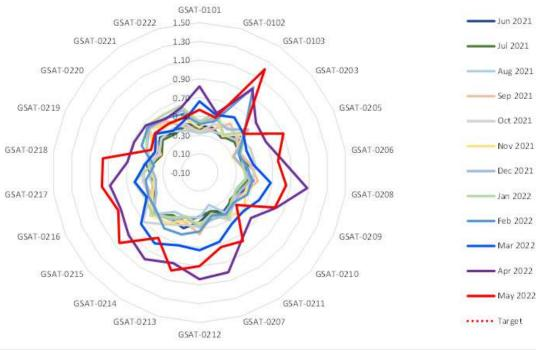
Galileo OS





Visit the GNSS Service Centre website www.gsc-europa.eu For more details on Galileo Services performance

Single Frequency Ranging Accuracy [m] - Worst Case of monthly 95%





@2022



- Roadmap to Open Service Full Operational Capability
- Two additional launches required (L12/L13) to ensure one spare satellite per plane, initially planned using Soyuz Launcher
- Consolidation of launch plan on-going with Arianespace based on development plan for Ariane 6-2 Launcher
- Service availability already 98-99%
- New ground segment deployed
- New satellite software to bring INAV message improvements (Faster acquisition and data robustness)
- Improvements do not depend on completion of the constellation
- Target Q1 2023 for New OS Service Definition Document including extended operation mode, faster incident notification and other improvements



OSNMA



- Long awaited GNSS feature becoming a reality!
- OSNMA SIS ICD and receiver guidelines for Public Observation ready since Nov'21
- OSNMA stably transmitted worldwide in E1B for almost one year
- Initial Service declaration foreseen for first half of 2023
- First OSNMA receivers in the market available



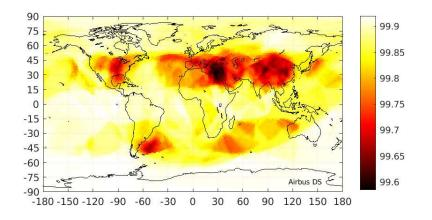
Public Observation NOW OPEN

(EUSPA :

OSNMA-transmitting satellites

	1 sat. over 30°	1 sat. over 20°	2 sat. over 10°	4 sat. over 5
Jun. 2022	96.7 %	99.5 %	98.8 %	96.0 %
May 2022	98.4 %	99.5 %	98.3 %	80.9%
Apr. 2022	98.5 %	99.2 %	98.6 %	83.3 %
Mar. 2022	97.4 %	98.7 %	97.3 %	79.0 %
Feb. 2022	98.9 %	99.7 %	99.1 %	85.9 %
Jan. 2022	99.0 %	99.4 %	98.1 %	82.2 %
Dec. 2021	98.9 %	99.4 %	98.7 %	83.4 %
Nov. 2021	97.4 %	97.8 %	97.3 %	80.7 %

Results in EU; NB: less than 4 sats allow OSNMA PVT; source: JRC



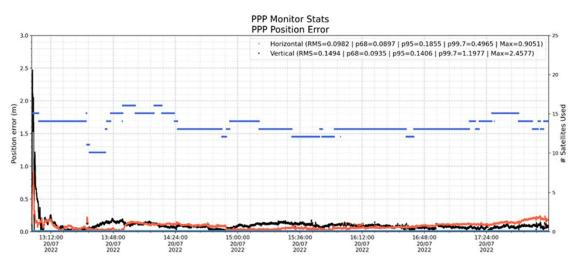


High Accuracy Service



- HAS SIS ICD available since May '22
- Since July '22, HAS signal also available worldwide with orbit and clock corrections and biases for Galileo (E1, E5a/b, E6) and GPS (L1C/A, L2C)
- Still in validation phase, but very high performance already!
- Initial Service declaration foreseen for end '22, including an internet-based correction distribution service





Initial HAS Galileo+GPS, 2f iono-free, float, open sky, static. Based on MagicPPP/PAULA project



Search and Rescue



- Service performing extremely well
 - forward link (since Dec 2016)
 - return link (since Jan 2021)
- EU Coverage with 3 MEOLUT
- Extension to Indian Ocean with 4th MEOLUT in Q1 2023 (Reunion Island)

New features coming:

- EUROCAE approved remote beacon activation from 2023
- Quicker rescues enabled via distress beacon position sharing
- Two-way communication possible using return link feature









Emergency Warning Service



- On-demand broadcast (L1 band) of alerts and guidance to population at risk
- Alert activation decided by national civil protection
- Public demonstration phase Q1 2023 to Q3 2023
- Service declaration 2024





Galileo
Emergency
Warning
Service



Advantage of Galileo EWS:

- Reaches population at large scale in ~ 1 minute
- No specific equipment needed. Simply a user terminal with Galileo chipset in it
- Available also when terrestrial alert systems are down (collapsed or saturated)

COMMON STANDARD NOW AGREED WITH JAPAN



Other Services coming



- Advanced timing service
- Space Service Volume
- ARAIM for safety of life application
- Contribution to ionosphere prediction









Support to Users





Performance monitoring and reporting

• Galileo Reference Centre

Service notice, NAGUs, Helpdesk, training, support to startups

• Galileo Service Centre



Testing lab for new features

• Joint Research Centre

Market development & User Consultation EUSPA

Receiver developments

- Fundamental elements programme
- Bilateral agreements with manufacturers





G2G and Beyond



- Legal basis and requirements baseline in place
- Budget available
- Fast Track towards
 Galileo 2nd
 Generation
- R&D activity in parallel to maintain security of supply and study emerging concepts for GNSS (LEO-PNT)

From R&D....



2013-2019 EGEP & H2020 Technologies and System Studies

2025-2026 First G2G Satellites & G2G IOV



2020 System, Satellite and Ground Procurements

2028 G2G Initial Operational Capability



...to launch and exploitation!

2031+
G2G Full Operational
Capability



Resiliency Above All



- GNSS applications are ubiquitous and need additional resilience
 - Resiliency of GNSS (signals modulation/power, authentication, receivers, antenna, ..)
 - Interference / Spoofing detection capability (on ground, inside receiver, through space)







- -> target new missions and exploit synergies with EU Secure Connectivity initiative LEO PNT
- -> Testing and Demo Day in Joint Research Centre Alt PNT
- New version of European Radio Navigation Plan
- Regulatory actions in Europe and at ITU





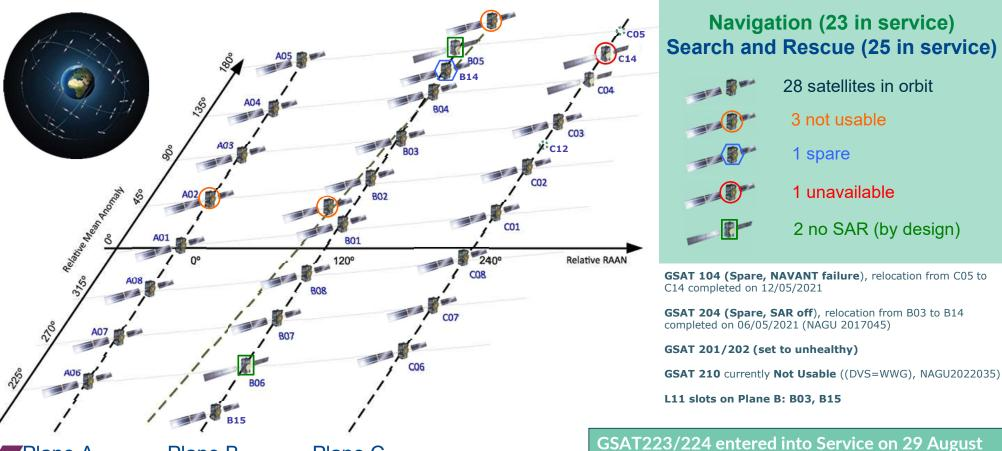
Plane A

Plane B

Plane C

Galileo Constellation Status:

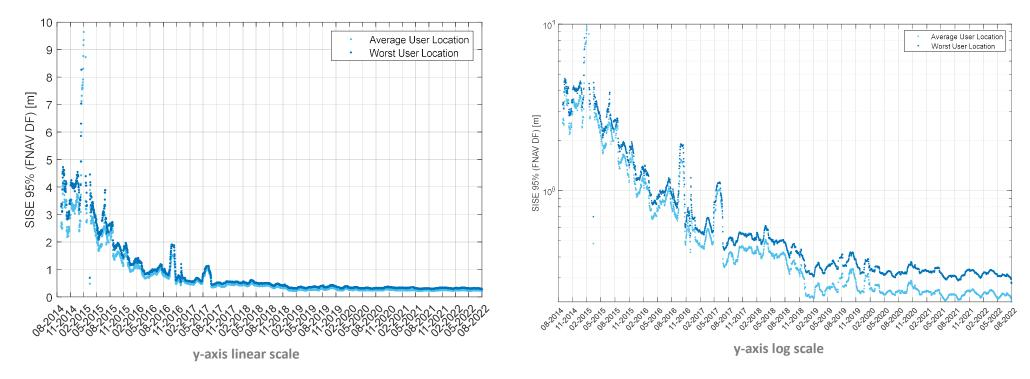






As-observed Ranging Performance STABLE





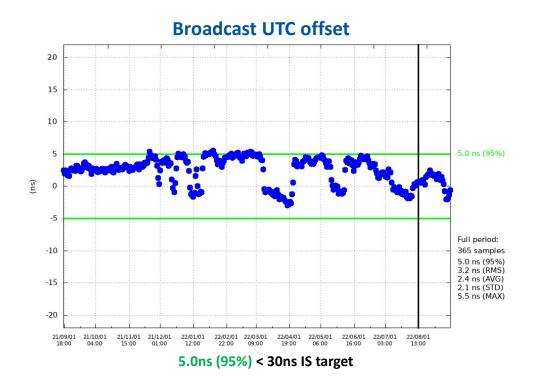
Very stable Signal In Space Ranging Error (SISE) trend → 0.22m (95%) all satellites, in July (FNAV)

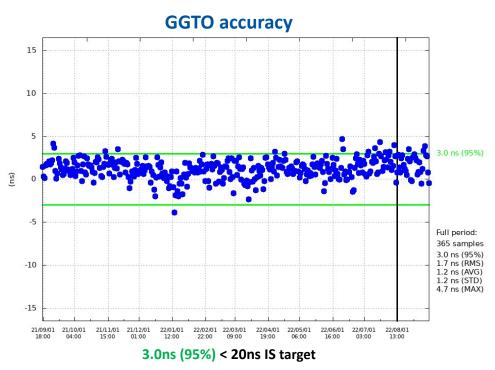




Galileo Timing Accuracy STABLE







• Evaluated with calibrated timing GPS/Galileo receiver operated in UTC(k) laboratory (PTB, INRIM)



Working together as a team





