Overview of MSAS

MTSAT Satellite-based Augmentation System

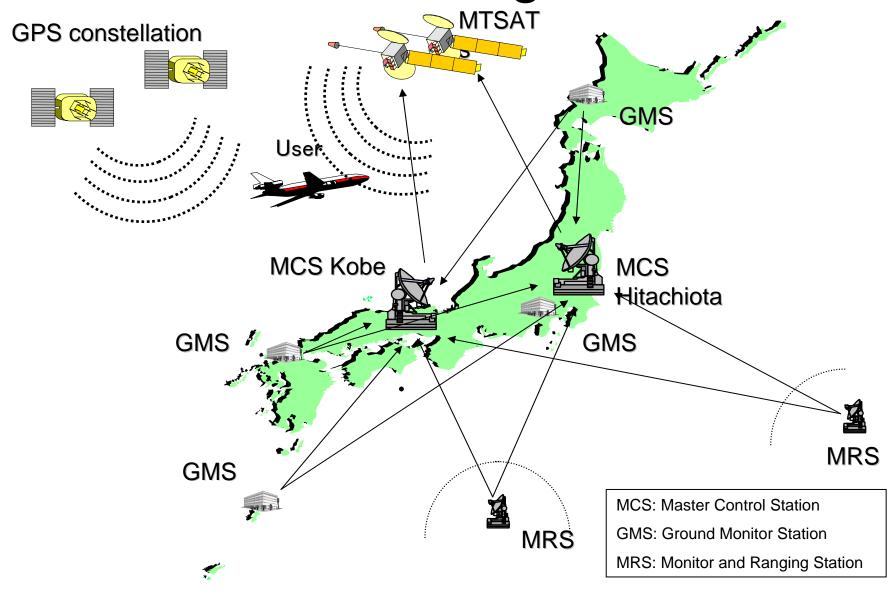
ICG EXPERT MEETING ON GLOBAL NAVIGATION SATELLITE SYSTEMS AND SERVICES

July 15, 2008 Montreal

Hideki Manabe
Office of Aeronautical Satellite Systems
ATS engineering division
Japan Civil Aviation Bureau



MSAS configuration



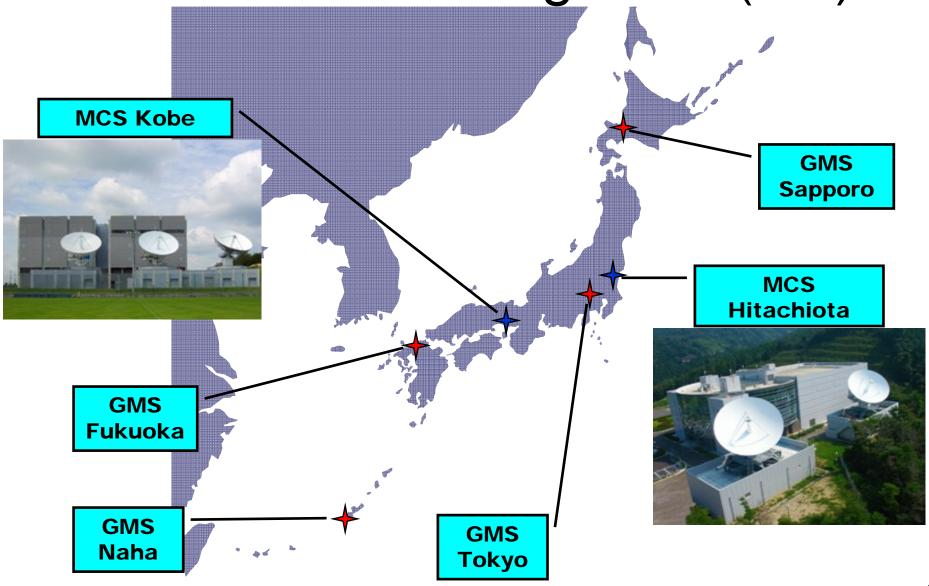
MSAS Space Segment(1/2) MTSAT-1R @140E



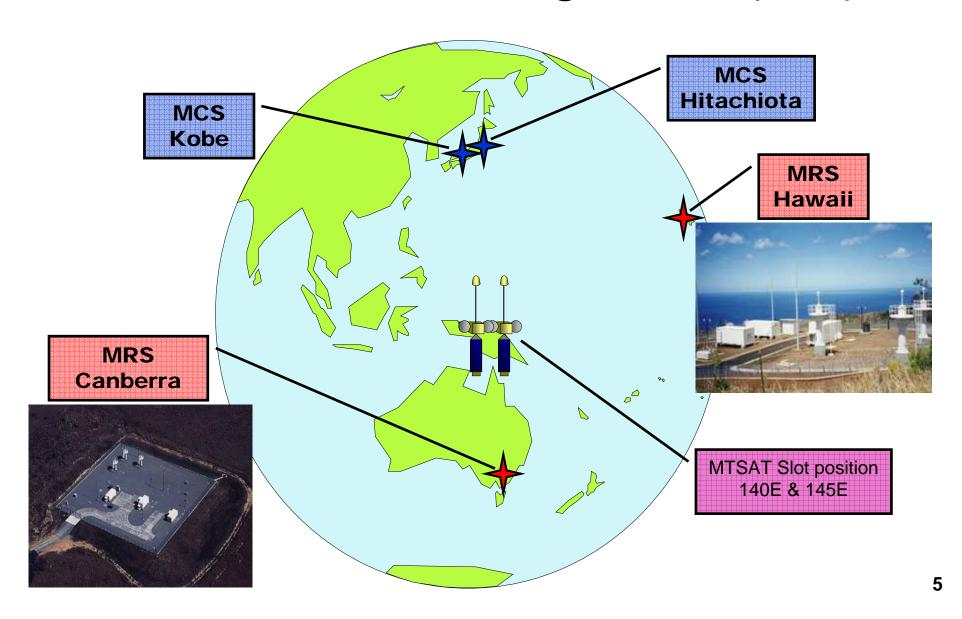
MSAS Space Segment(2/2) MTSAT-2 @145E



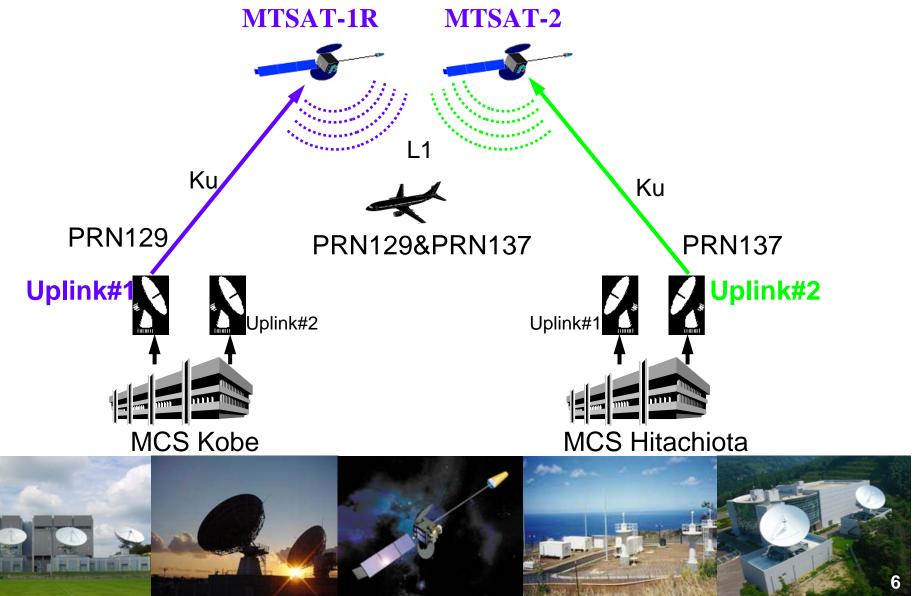
MSAS Ground Segments (1/2)



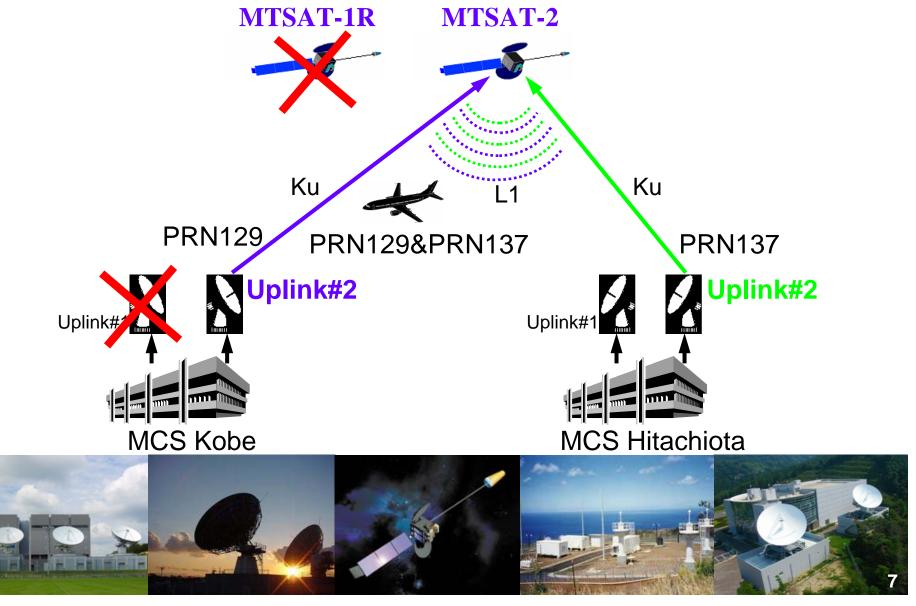
MSAS Ground Segments(2/2)



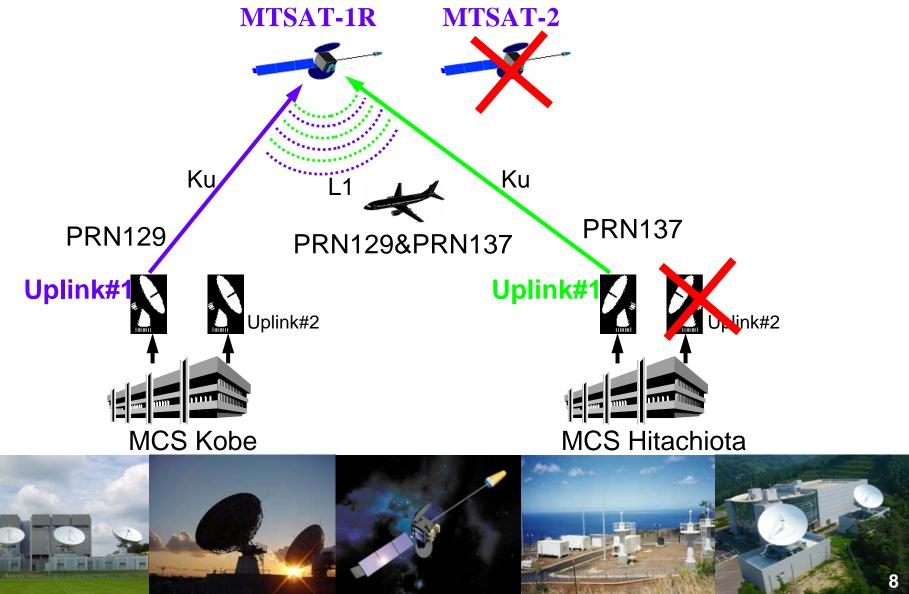
Multiple GEO Configuration(1/3)



Multiple GEO Configuration(2/3)



Multiple GEO Configuration(3/3)



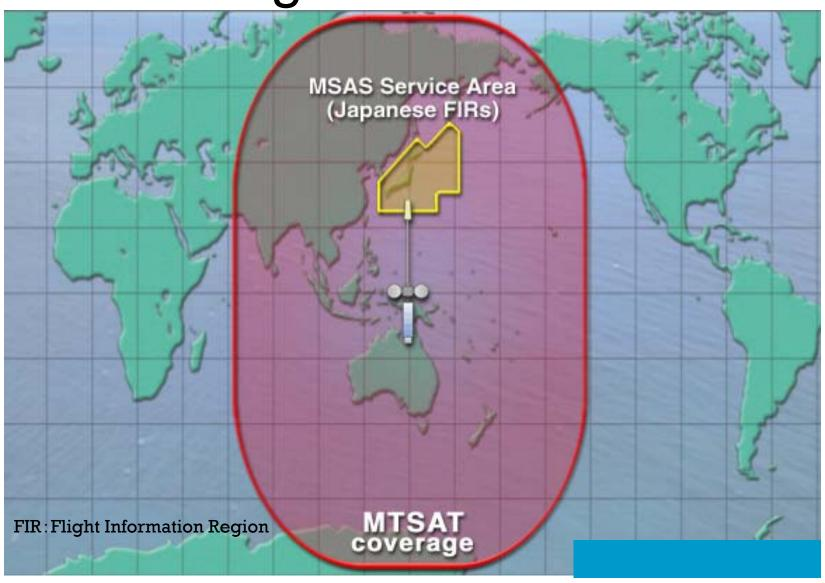
Signal specifications

- RF characteristics are compliant with ICAO SARPs paragraph 3.7.3.4.4.
 - Frequency; L1 1575.42MHz
 - Band width; 2.2MHz
 - 500 BPS FEC
 - Signal strength on the earth surface >-161dBw

.



Coverage & Service Area



Performance

-Requirements-

For Non-precision approach

- Horizontal Accuracy (95%)
 - Less than 220m (with SA on)
- Integrity (Probability of HMI)
 - Less than 1x10⁻⁷/hour
- Availability
 - Less than 99.9%



Performance

-Actual-

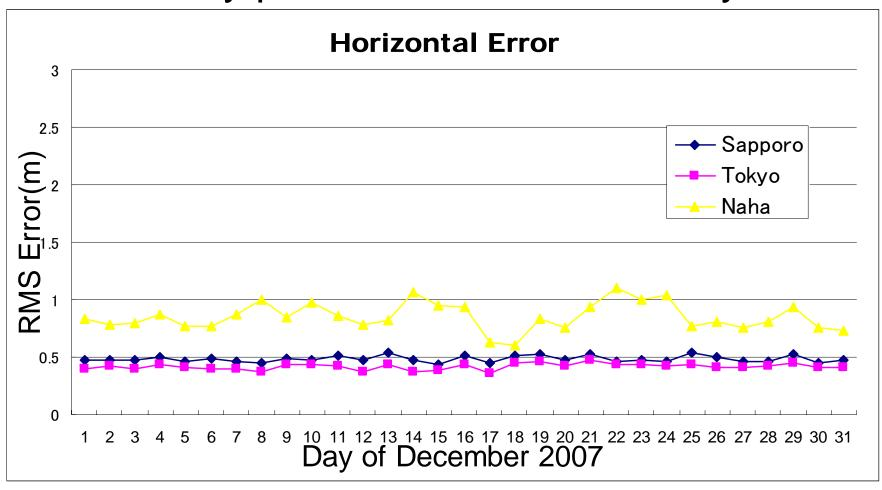
For Non-precision approach

- Observed Horizontal Accuracy
 - Less than 2.2m
- Integrity (Fault Tree Analysis Result)
 - 0.903x10⁻⁷/hour
- Observed Availability
 - 99.91%



Performance

Daily plot of observed accuracy



Service provision

- Service for air navigation
 - 24hours a day, 7days a week
 - Operational Information is provided as NOTAM
 - Service Interruption, degradation of service
 - En-route through Non Precision Approach phase of flight
 - Performance improvement plan is now under consideration



Thank you!

