

The International GNSS Service IGS and the ICG: Status Update

John M. Dow¹ and Ruth E.Neilan²

¹Chair, IGS Governing Board; ESA/ESOC, Darmstadt, Germany ²Director, IGS Central Bureau; JPL, Pasadena, USA

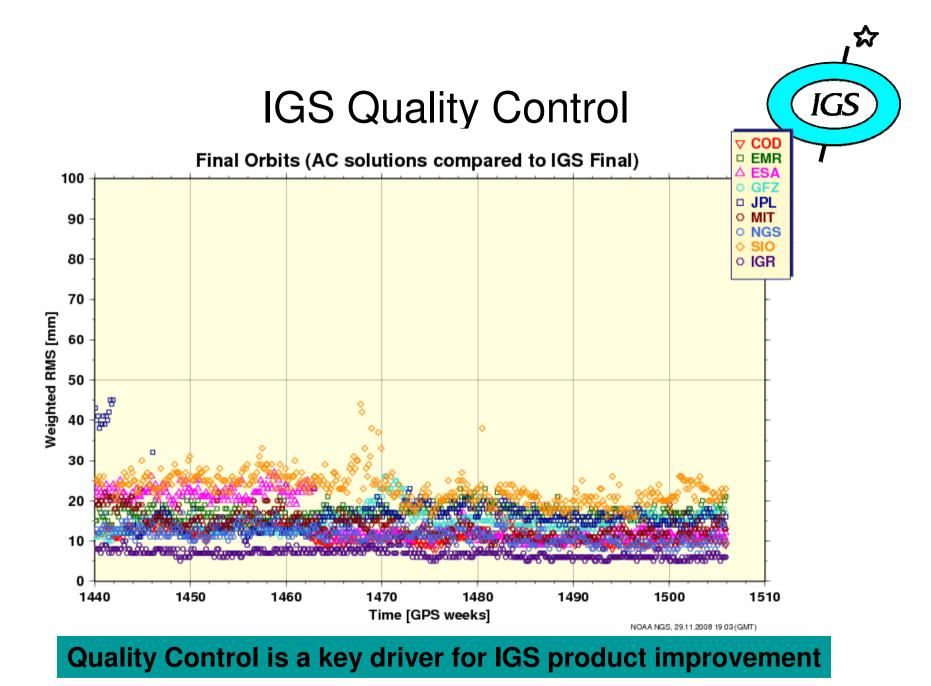
ICG-3, Pasadena, USA, 8-12 December 2008

IGS Core Products



- Data from a global network of tracking stations
- Precise orbits (few cm), predictions (<10 cm)
- Clock corrections (satellite, ground: <1 ns)
- Ground positioning (<1 cm)
 - Consolidated input of GNSS to the International Terrestrial Reference Frame (ITRF)
- Ionosphere maps
- Troposphere corrections (water vapour)

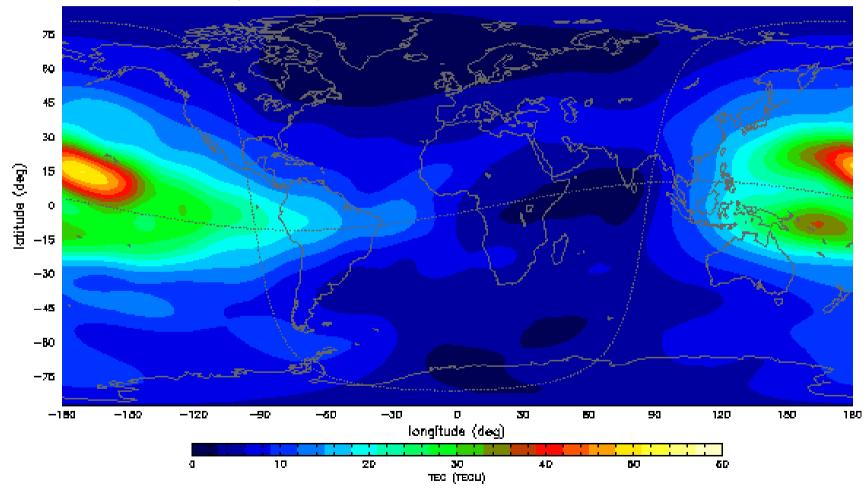
IGS products in constant development



ICG-3, Pasadena, USA, 8-12 December 2008

Full Exploitation of the GNSS Signals:

TEC MAP (height= 450.0 km) at 2008/10/16,00:00:00 esa/esoc SH: spherical harmonic model from 173 stats; n = 15, m = 15



ICG-3, Pasadena, USA, 8-12 December 2008

IGS Analysis Centre Workshop 2008

- IGS Analysis Centre workshop was held at Miami from 1 to 5 June 2008
- Organised by NOAA/NGS, who have taken over the AC Coordination function from GFZ Potsdam for a 4 year term
- Topics included:
 - Real-time
 - Re-processing data 1994-
 - Antenna phase centre calibrations
 - Site standards (antenna monuments, receivers for new signals)
 - Analysis standards
 - Multi-GNSS solutions
- Governing Board decided to set up new Infrastructure Committee

IGS

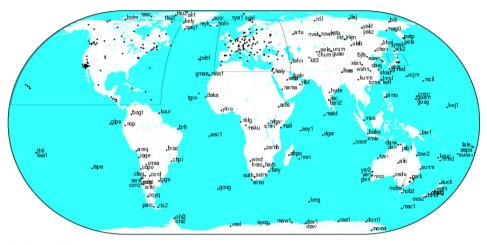
IGS as a multi-GNSS Service



- · Galileo: IGS/IAG centres are involved in
 - 13 station global Galileo Experimental Sensor Station network, now tracking GIOVE-A & -B
 - Galileo Geodetic Reference Provider Prototype
- Continuing independent monitoring of operational GNSS's (currently GPS, GLONASS) and their spatial and time references
 - Glonass orbit solutions from 4 IGS centres consistent to 5 cm
- Multi-system GNSS solutions
 - Two AC's are providing fully compatible GNSS solutions: GPS + GLONASS
 - Multi-system IGS GNSS product is feasible but GLONASS tracking network still lacks good global distribution

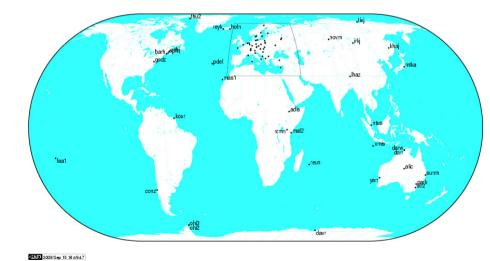


IGS Tracking Networks



GPS

GM7 2008 Jul 14 16:56:33



Glonass

ICG-3, Pasadena, USA, 8-12 December 2008

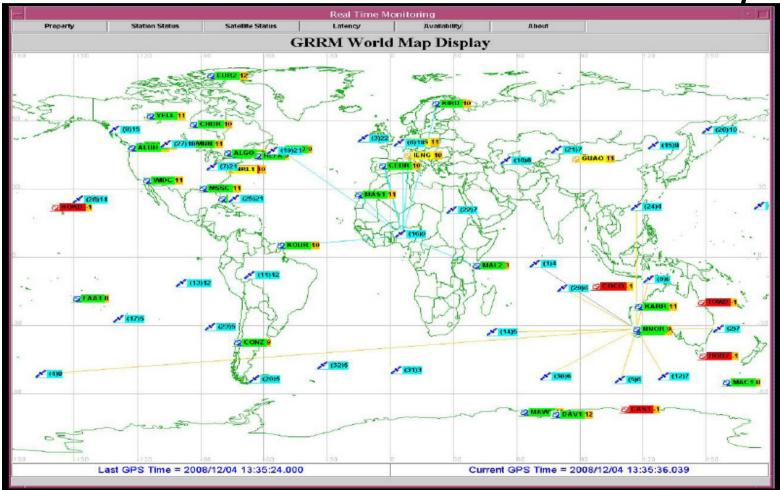
IGS Real-time Pilot Project



- Maintain a global IGS RT receiver network, generate RT products (orbits, clocks), and investigate standards for RT data and products
- Official start in April 2008 with up to 50 RT stations, 33 participating organisations
- Currently 5 active ACs (NRCan, ESOC, BKG, DLR, GMV)
- ESOC provides Analysis Centre Coordinator for Pilot Project
 - Typical real-time clock rms: 0.2-0.3 ns (vs 4ns for Broadcast)



IGS Real-Time Monitoring

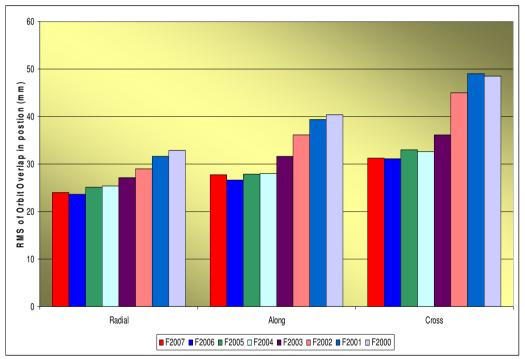


ICG-3, Pasadena, USA, 8-12 December 2008

IGS Re-processing



- Re-process all IGS data since 1994
- Generate homogenous time series of IGS products
- 8 Analysis Centres, 4 Combination Centres
- Contribute to the
 ITRF2008 realisation
- Relevant for Global Geodetic Observing System (GGOS)



Global Geodetic Observing System

- GGOS is the contribution of space geodesy to GEOSS
 GEOSS = Global Earth Observing System of Systems
- GGOS is the prime project of the International Association of Geodesy (IAG)
 - IGS is a key player in GGOS together with all other space geodetic techniques (ILRS, IVS, IDS) and the IERS
- The GEOSS/GGOS framework will require homogeneous and uniform sets of products:
 - Following the latest international standards and models
 - Available in real time and in post processing
 - Re-processing and real time monitoring likely to become <u>core</u> IGS activities

Conclusions



- The IGS provides a reference for many GNSS applications
 - Reliable, rapidly available, highest accuracy products for a large user community
- Quality Control is a key driver for the IGS
 - Continuous product comparisons and feedback motivate improvements
- Even after 15 years of "routine operations" there is still very much innovation and development within the IGS
 - New developments in 2008
 - More multi-system GNSS solutions
 - Real Time Pilot Project
 - Re-processing
- More at http://www.igs.org
- Interoperability between the systems extremely important
 - Key role for International Committee on GNSS

GNSS at Malindi, Kenya





Collocated monitoring of GPS, Galileo/Giove, GLONASS (also at Kourou and Tahiti)



ICG-3, Pasadena, USA, 8-12 December 2008

Galileo Science Conference: Padova



- Follows successful 1st Colloquium on Scientific Uses of Galileo in Toulouse, October 2007
- Organised by Galileo Science Committee, which is now developing a "Science Opportunities Document"
- 2nd conference in Padova, 14-16 October 2009
- Topics related to (e.g.):
 - Earth sciences
 - Metrology and reference frames
 - Fundamental physics and relativity
 - Processing of Giove data