



United Nations/Moldova/United States of America Workshop on the Applications of Global Navigation Satellite System (GNSS)

Development of geodetic databases for real time MOLDPOS service

As. Prof. Dr. Vasile Chiriac As. Prof. Dr. Vasile Grama As. Prof. Dr. Livia Nistor MSc. Andrei Iacovlev Prof. Dr. ing. Reiner Jager MSc Ghadi Younis Dipl. Ing. Stephan Seiler Dipl. Ing. Simone Kalber Dipl. ing. Peter Spohn



Technical University of Moldova



Agency for Land Relations and Cadastre (ARLC)



Hochschule Karlsruhe Technik und Wirtschaft UNIVERSITY OF APPLIED SCIENCES

Participating institutions

Memorandum of understanding between Academy of Science of Moldova and Federal Ministry of Education and research of Germany signed on 14 March 2008



Academy of Science of Moldova (ASM)



Federal Ministry of Education and Research of Germany

Bilateral Research Program to fund 1 year projects: 25 000 EURO from German site and 10 000 EURO from Moldavian site.



Technical University of Moldova (TUM)



Agency for Land Relations and Cadastre (ARLC)



Hochschule Karlsruhe Technik und Wirtschaft UNIVERSITY OF APPLIED SCIENCES

In 2008-2009 the Technical University of Moldova and in collaboration with Karlsruhe University of Applied Sciences had applied application on Development of a High Capacity Real-Time GNSS Positioning Service using new RTCM 3.1 transformation messages that can be integrated in MOLDPOS - Project launched by Agency for Land Relations and Cadastre (ARLC) funded by Norwegian Government.

Participating institutions

The Karlsruhe University of Applied Sciences has been:

- Developing complete infrastructure (transformation parameter concepts, computation software and technical standards in GNSS-industry in the recent years)
- The scientific member (2003 2007) and fully involved into the international RTCM working group on transformation messages
- The second German partner has been involved as link between state and private GNSS-services, GNSS-industry and GIS and university into the developments

The Agency of Land Relation and Cadastre has experience in:

- Installation, maintenance and operation of EPN GNSS reference station
- GNSS network measurement and processing

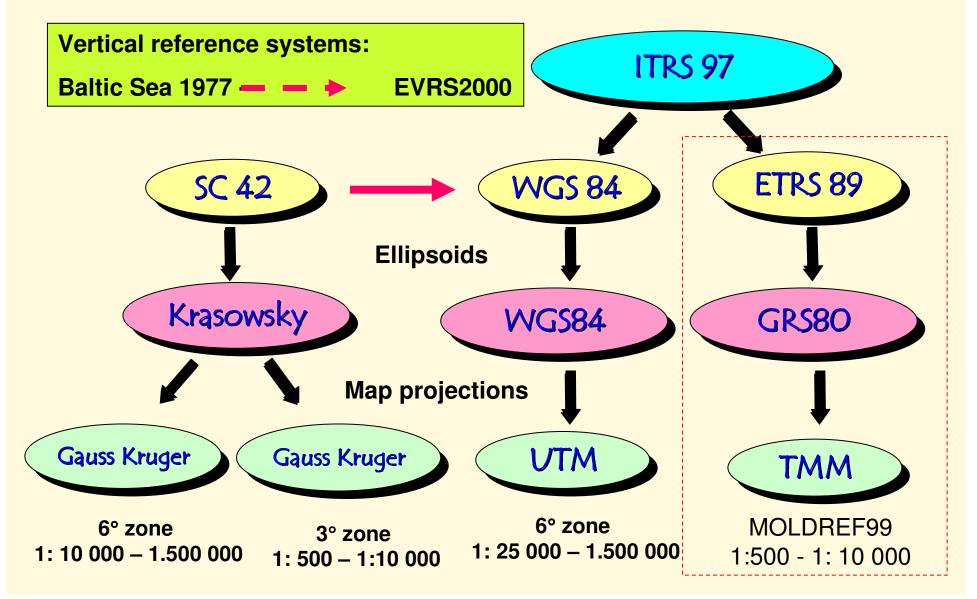
The Technical University of Moldova has experience in:

- Installation, maintenance and operation of EPN GNSS reference station
- GNSS/RTK measurements and processing
- Generation and distribution of differential corrections

Project objectives


- Development of a communication architecture for providing RTCM 3.1 transformation messages
- Development of a general geodetic transformation databases concept
- Analysis and further scientific developments of bilateral approaches for the Height Reference Surface (HRS) modeling methods and numeric conversion procedure of ellipsoidal heights into normal heights
- Study of possibilities of Digital Finite Element Height Reference Surface (DFHRS) concept Implementation in MOLDPOS data-base
- Study of possibilities of concept and software Implementation in MOLDPOS to monitor permanently the coordinate integrity of the GNSS reference stations
- Testing out of the final DFHRS and COPAG/ DFLBF databases based on the Karlsruhe state of the art of the mathematical models

Introduction of New Reference Systems and Map Projections

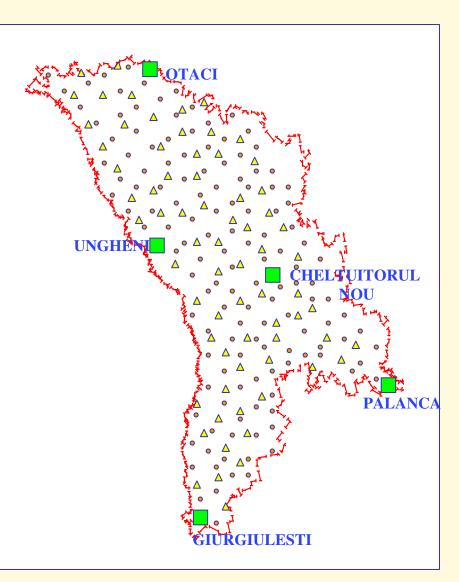


Development of the National GPS Network

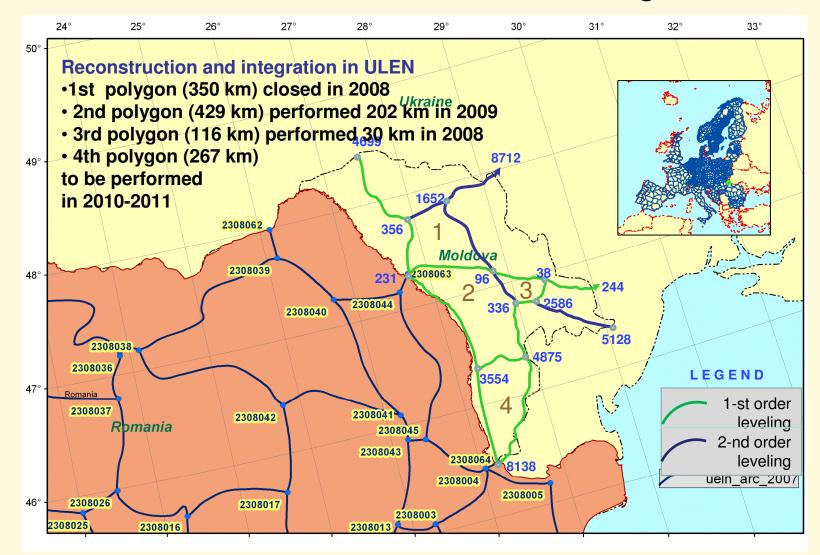
- GPS measurements (1999-2002)
- EUREF sites (5)
- △ first-order sites (72)
- second-order sites (418)







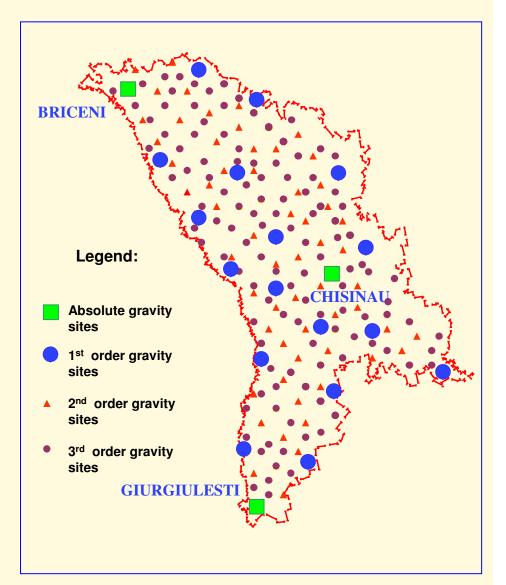
Reconstruction of the National Leveling Network



Development of The National Gravity Network



- 17 first order gravity stations (2006) with RMS < 10 μ Gal
- 112 second order gravity stations (2007-2008) with $$\rm RMS<20$\ \mu Gal$
- 271 third order gravity network performed (2008-2009) with RMS < 40 μGal
- 1511 third order gravity network to be performed (2010-2011)
- Total: 2012 gravity stations (4x4 km)



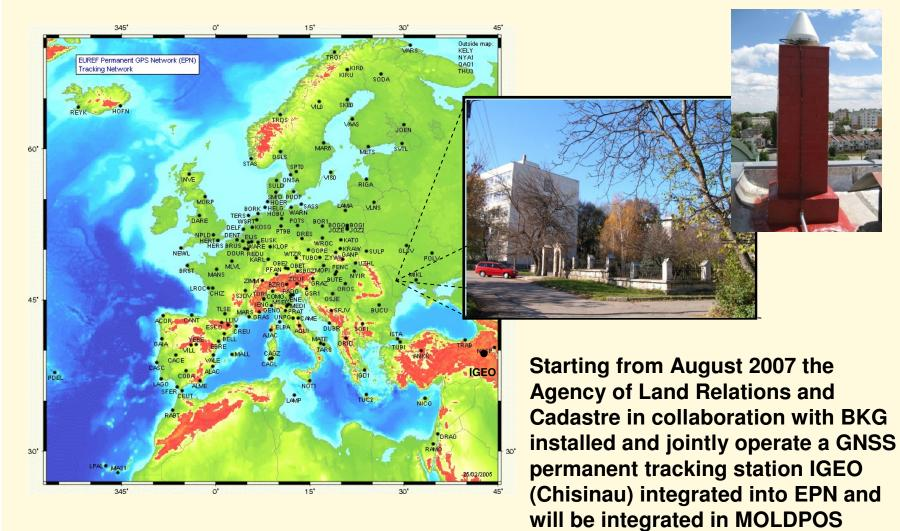
Installation and maintenance of the permanent GNSS reference station in Technical University of Moldova





Starting from August 2006 CTIG station in Technical University of Moldova was installed in the frame of educational project JEP-24243-2003, TACIS-TEMPUS (http://ctig.utm.md/?module=projects& action=1&project id=6);

Installation and maintenance of the EPN GNSS reference station

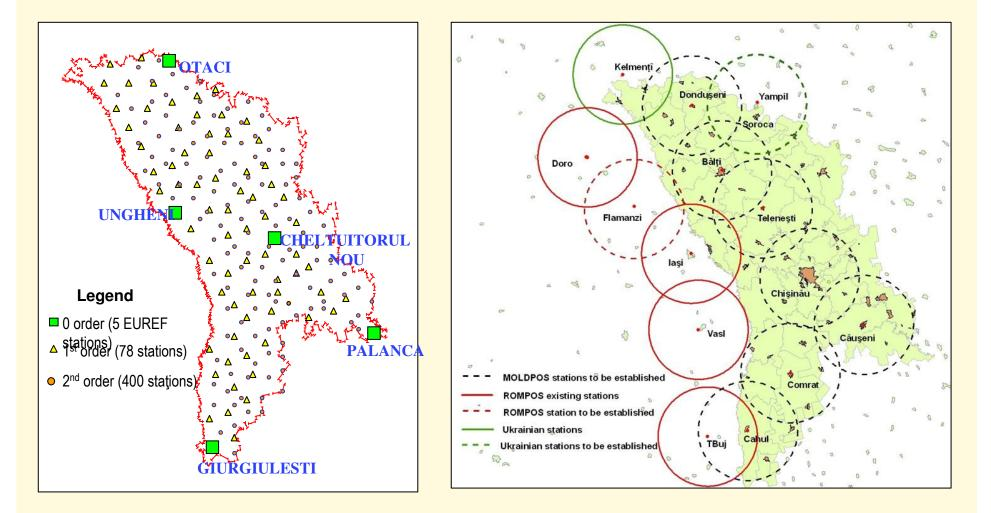


(www.ingeocad/igeo)

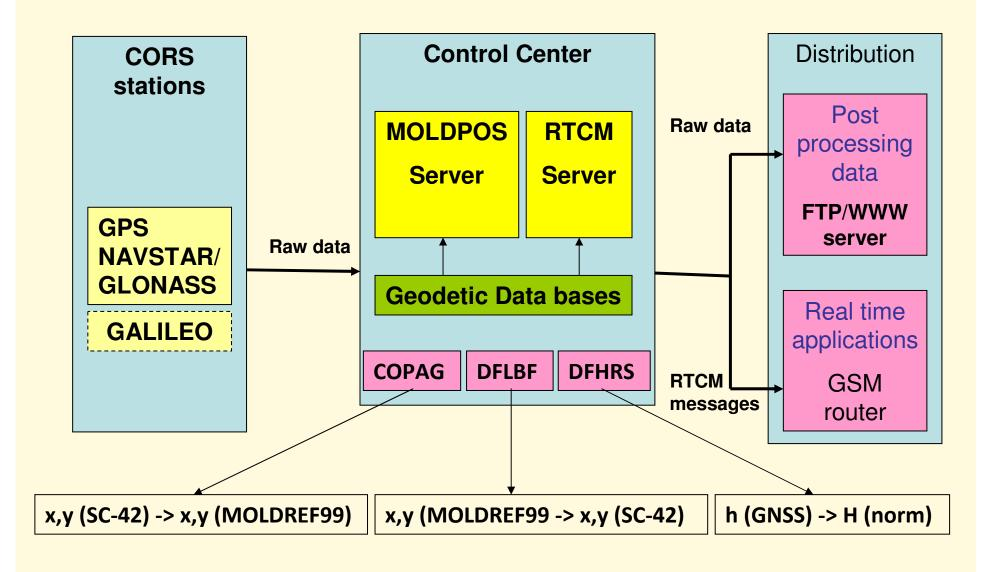
Decision of GNSS Permanent Network Establishment

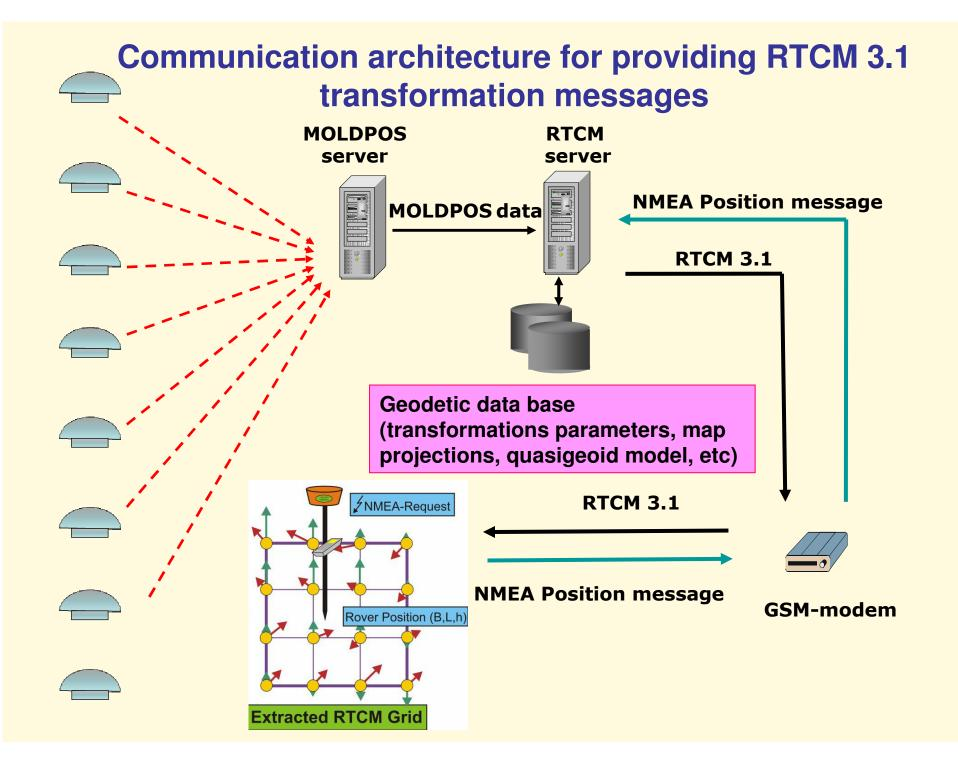
GPS "passive" network (1999-2002)

GNSS "active" network (2010)

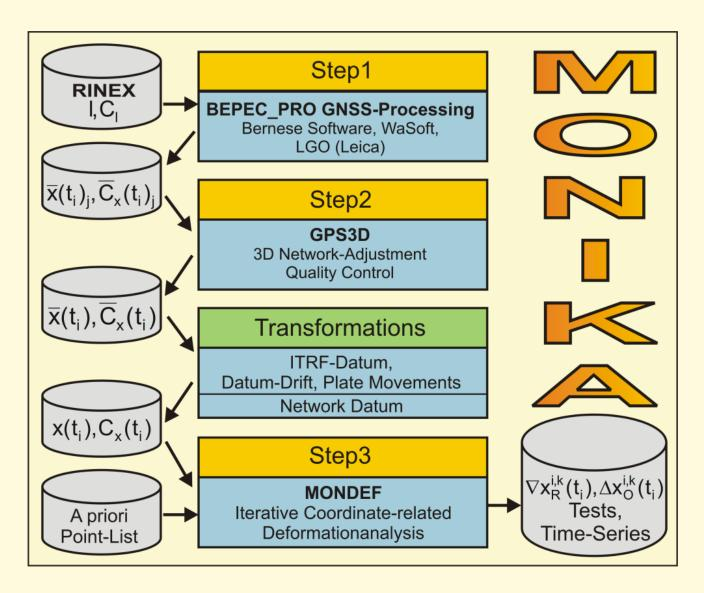


Geodetic databases development



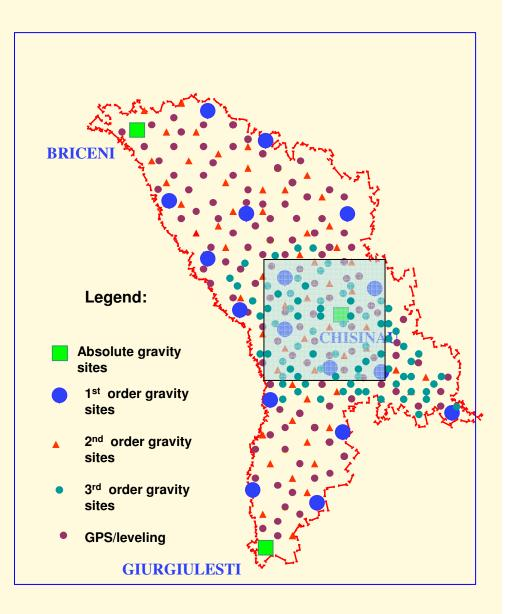


Monitoring by the Karlsruhe approach (MONIKA) service



Testing out of geodetic databases

- •Computation of quasigeoid model and HRS for testing zone using gravity and GPS/leveling measurements
- •2D Transformation parameters computation using GNSS measurements on the old network SC-42
- •Generation of RTCM 3.1 transformation messages and testing the accuracy of RTK measurements using existing permanent GNSS stations
- •Testing of MONIKA software on the planned MOLDPOS permanent GNSS stations



Conclusions

- The new RTCM 3.1 transformation messages allows the GNSS service to provide their users with all necessary information for 2D positioning and GNSS-based height computation related to the national HRS
- Improvement of normal height determination accuracy from GNSS measurements and organizing the MOLDPOS service to generate and distribute differential corrections and height anomalies generated from the high precision quasigeoid model
- Transformation Parameters data bases can be used by a large spectrum of users (geodetic works, cadastral surveying, GIS applications, mapping and boundary marking, etc.)
- MONIKA Monitoring system can be the basis of support of scientific applications (landslide and floods monitoring, environmental research, geohazard prediction, geodynamic investigations etc.)





United Nations/Moldova/United States of America Workshop on the Applications of Global Navigation Satellite System (GNSS)

Thank you for attention



Technical University of Moldova



Agency for Land Relations and Cadastre (ARLC)



Hochschule Karlsruhe Technik und Wirtschaft UNIVERSITY OF APPLIED SCIENCES