MODERNISATION WITH CURRENT CAPABILITY & CAPACITY

Tonga's Positioning Operation

Geodetic Survey Services Ministry of Lands & Natural Resources Government of Tonga







Content

- Tonga Strategy
- Current capacity
- Monthly operation
- Challenges
- Way Forward
- Conclusion







Accurate Positioning Tonga Strategy

• Aligning with Tonga Strategic Development Framework II

	NATIONAL IMPACTS	A PROGRESSIVE TONGA SUPPORTING A HIGHER QUALITY OF LIFE FOR ALL PEOF							
	NATIONAL OUTCOMES	More inclusive, sustainable and dynamic, knowledge based economy		More inclusive, sustainable and balanced urban & rural developmen across island groups			More inclusive, sustainable and effective land & environment management and resilience to climate & risk		
TONGA STRATEGIC DEVELOPMENT FRAMEWORK II	ORGANISATIONAL OUTCOMES	1.4. Improved public enterprise performance	2.7. Better care & support for vulnerable people in particular the disabled	4.2. More reliable, safe and affordable transport services	4.4. More affordable buildings and other structures	4.5. Improve the use of research & development focussing on priority needs.	6.1.Improved land use planning & management for private & public spaces	6.2.Improved use of natural resources for long term flow of benefits	6.3.Improved resilience to natural disasters and impact of climate change
ACCURATELY POSITIONING TONGA STRATEGY	Strategic Priorities		FRAME ALIGNE	D REF	DERN HEIGHT ERENCE FRAM	E	NATIONAL CORS Network for Tonga	GEODET	VORK FOR



UNITED NATIONS Office for Outer Space Affairs





Accurate Positioning Tonga Strategy

• Aligning with Regional and Global Pans









Geodetic Survey Current Capacity

- Staffs
 - 4 graduate
 - 1 Chief Geodetic Surveyor
 - 1 Bachelor of Since
 - 1 BSC of mathematic
 - 1 current BSC of mathematic and physics
 - 5 Supporting staff
- Age
 - 2 is in his fourthly
 - 7 is in there twenty



UNITED NATIONS Office for Outer Space Affairs


• Equipment

- 5 GNSS (sea level project & GA)
- 1 Level
- 1 Total Station
- Software
 - Trimble Business Centre (TBC)
 - QGIS
 - Magnet Office



OPERATIONAL MONTHLY PLAN

CADASTRAL CONTROL



Vertical Network

OTHER PROJECTS

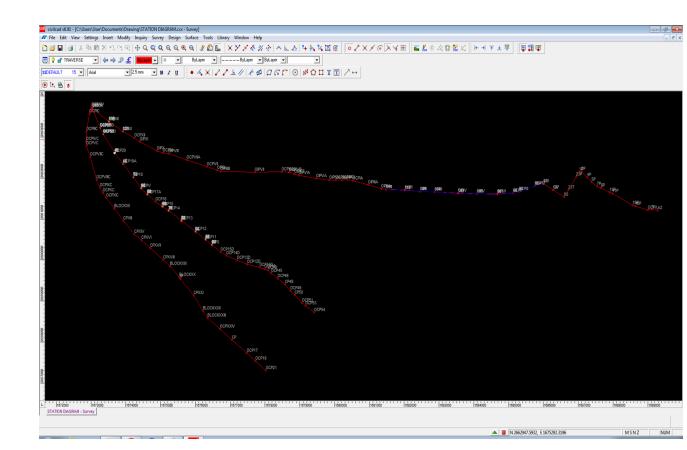
- •Locate existing primary cadastral controls
- Update Station diagrams
 Mark protections
- •Observe with GNSS

Locate & update station diagrams
Carry out GNSS Campaign
Carry out GNSS observation on geodetic marks, trig stations.

- •Complete levelling of BMs in Tongatapu for MSL height
- •Complete levelling in Tongatapu
- •Determine ellipsoidal height of BMs
- Tonga Renewable Energy Project
 Climate Resilience Sector Project
 New navigational chart for Tonga

CADASTRAL CONTROL

- 60% of Tongatapu Cadastral control has been Locate update Station diagrams
- Observe with GNSS



Located marks along Hihifo Rd, Loto Rd and Liku Rd

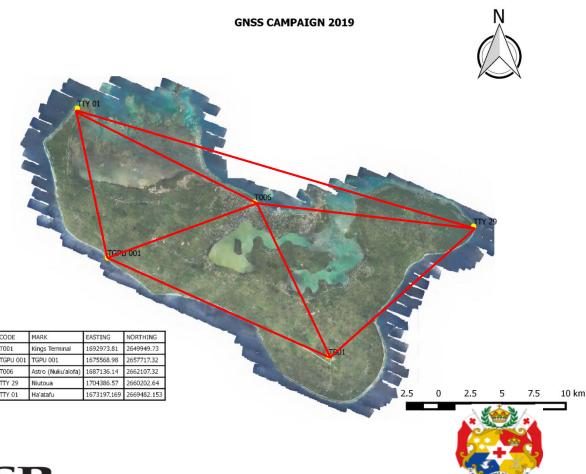






GEODETIC NETWORK

- 100% of Tongatapu geodetic trig stations has been relocated and observe with GNSS
- Annual weekly GNSS campaign its correlated with ASIA PACIFIC REGIONAL GEODETIC PROJECTED (APRGP GNSS campaign)



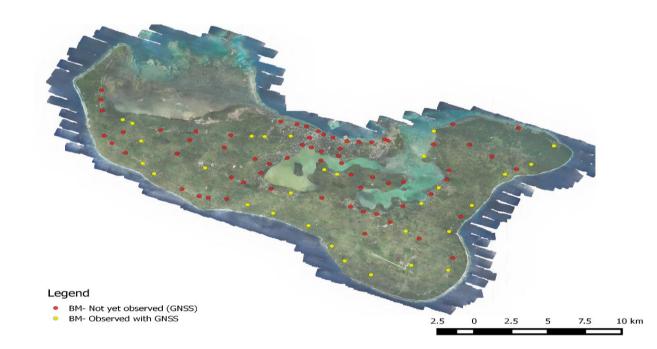




VERTICAL NETWORK

TONGATAPU BENCHMARKS

- 70% of Tongatapu BM has been relocated and Level.
- Leaving 30% of Tongatapu to be level.









MARK PROTECTION

- All BM were created on the 1990
- All of the most berried underground













Processing of GNSS Campaign Data

1. AUSPOS

- Online GPS processing service provided by Geoscience Australia.
- Static Observation Time; 2 hrs. to 6 days

OBSERVATION



PROCESSING

- 1st Order Survey- 6 Days
- **2nd Order** Survey- 24 *Hours*

Convert raw data into RINEX

- Submit .190 to AUSPOS
- Coordinates are adjusted using

CORS in the PSLGMP NETWORK



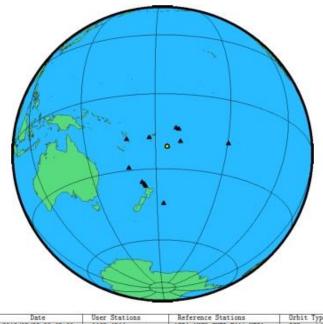


1 User Data

All antenna heights refer to the vertical distance from the Ground Mark to the Antenna Reference Point (ARP).

Station (s)	Submitted File	Antenna Type	Antenna Height (m)	Start Time	End Time	
0468	04681480.190	TRM57971.00 NONE	1.509	2019/05/28 20:43:30	2019/05/29 00:22:00	
4244	42441481.190	TRM55971.00 NONE	1.316	2019/05/28 22:05:00	2019/05/28 23:59:30	

2 Processing Summary



Date	User Stations	Reference Stations	Orbit Type	
2019/05/28 22:05:00	0468 4244	ASPA AUCK CHTI FAA1 KTIA LAUT NIUM NIUT NORF PTVL SAMD TONG WHNG	IGS rapid	

2

- Coordinates are in
- ITRF 2014

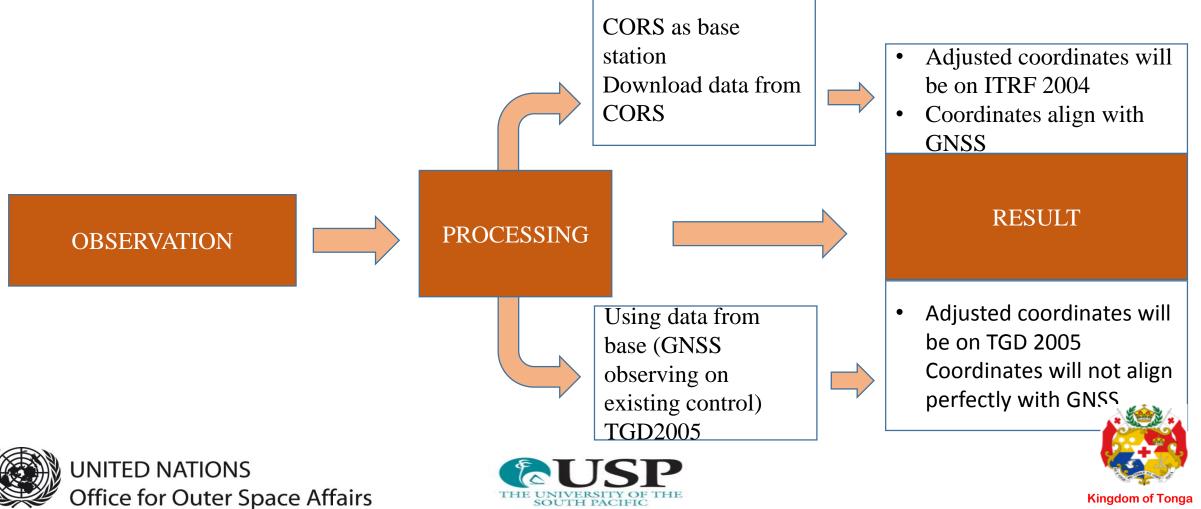


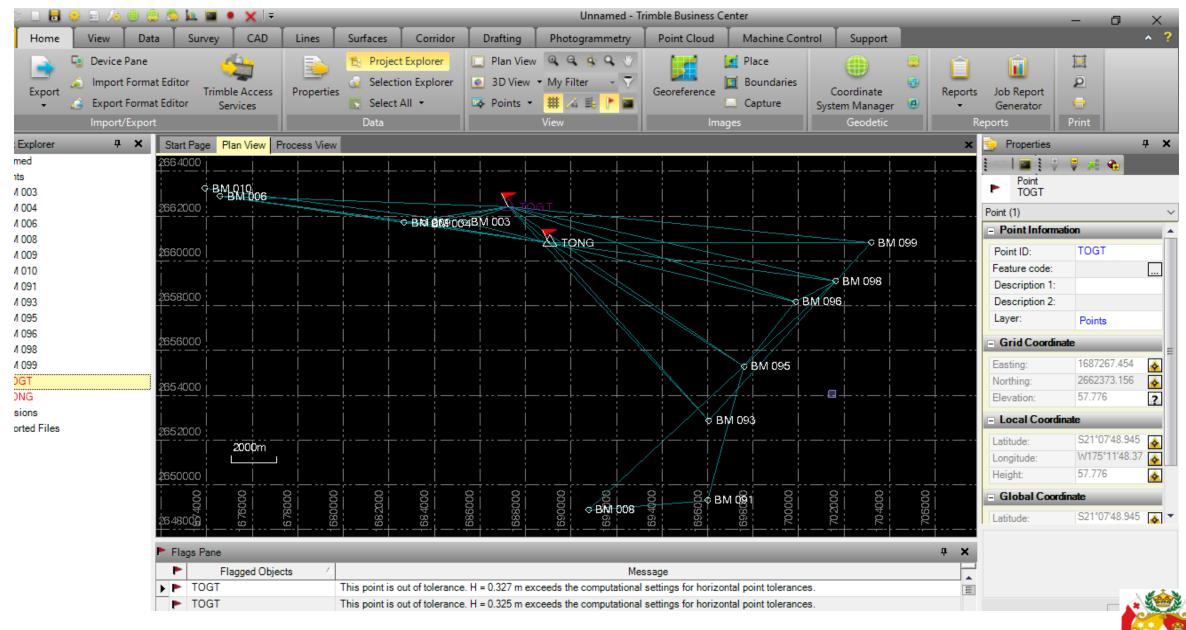


AUSPOS 2.3 Job Number: # 2594 User: siotasiamalolo at gmail com

2. Trimble Business Centre TBC

- GNSS/GPS data processing software
- Uses CORS as base station









OTHER PROJECTS

Other requested tasks apart from the daily planned activities;

- Tonga Renewable Energy
- Climate Resilience Sector Project-Monitoring waves
- New Navigational Chart.











JNITED NATIONS Office for Outer Space Affairs





CHALLENGES

- Not enough qualified staff
- Need more equipment and resources
- Lack of expertise is specific areas
 - National adjustments
 - Need in depth understanding on GNSS receivers and antenna
 - Gravity measurements
- Lack of funding to cover outer islands
- Need proper office space-previous office was destroyed by TC GITA







WAY FORWARD

- Purchase new GNSS
- Purchase new digital level
- Trainings on SNAP for conducting national adjustment
- Send staff for further higher qualification in specialized areas in geodesy

Complete Tonga's Positioning Strategy!







Conclusion

- Good result with existing capacity
- Current operation is part of the strategies.
- The Key is:-
 - Need more observation.
 - Need more data.
 - A fully utilised what on hand





