

Applications of GNSS

Ebony-Jean Ta'avili SkyEye Pacific Applications of GNSS Workshop







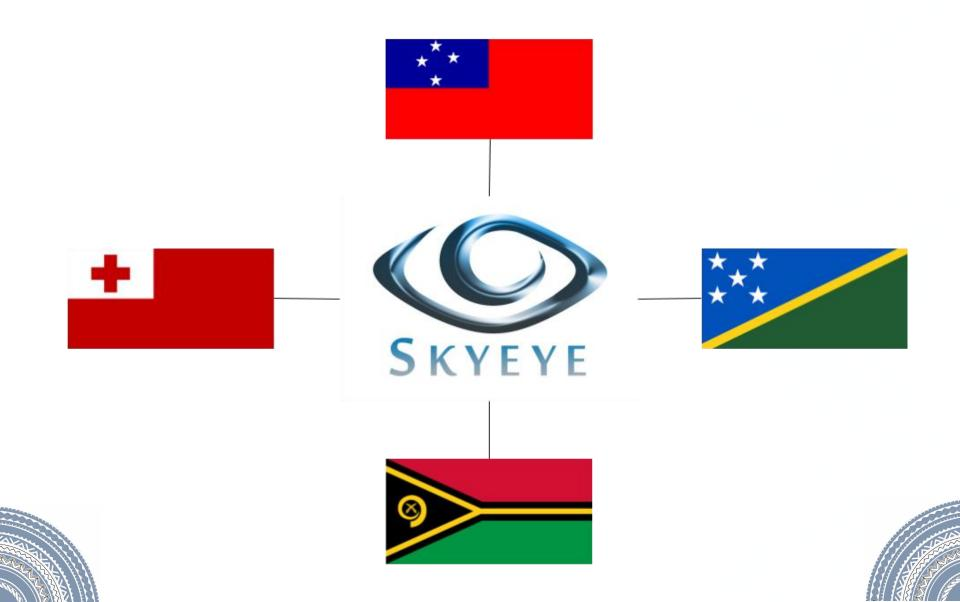
SkyEye Pacific

About SkyEye Pacific

- Solutions Company
- Vehicle Tracking, Remote Sensing & GIS, ICT, Real Estate
- Samoa Family founded, funded, owned and operated
- Operating for over 5 years
- Registered Company in Samoa 2015, Solomon Islands 2016, Vanuatu 2017, Tonga 2018

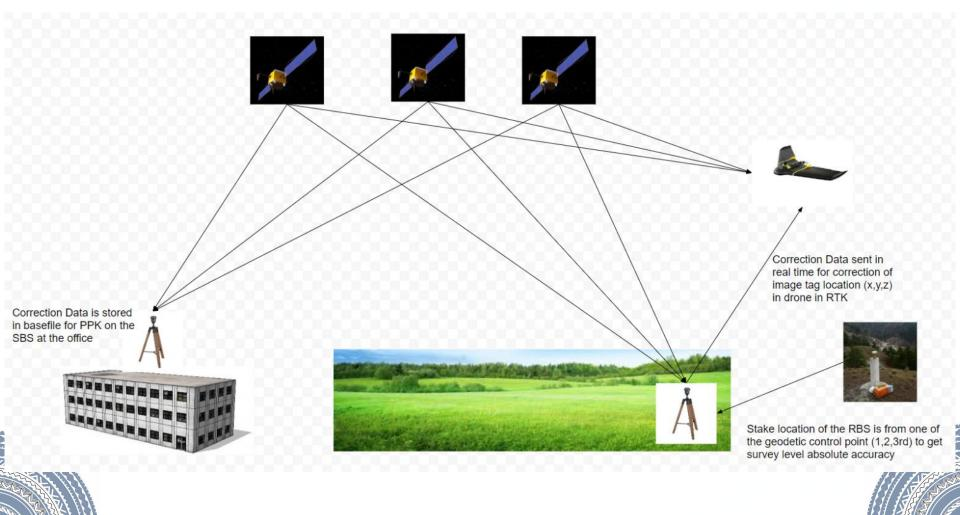


Vision Compasion Solutions



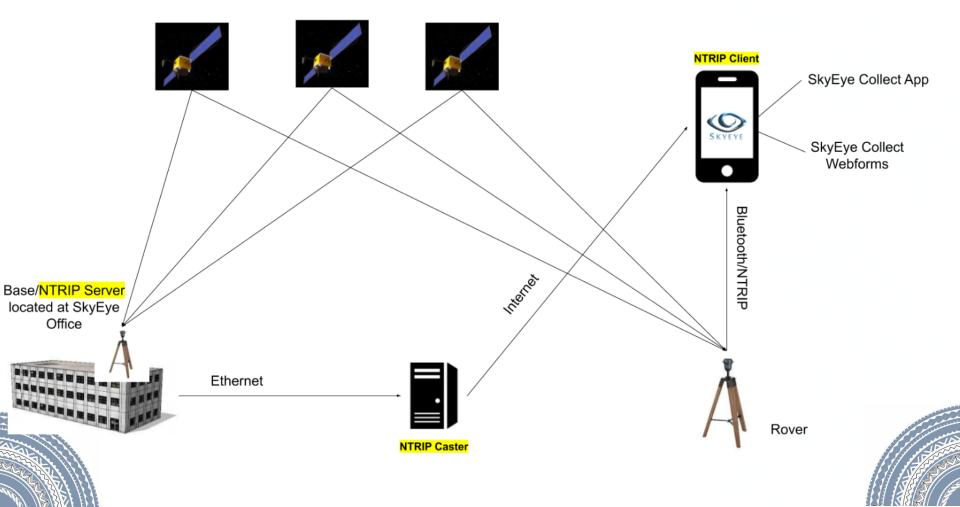


SkyEye Precision Network (SPN)



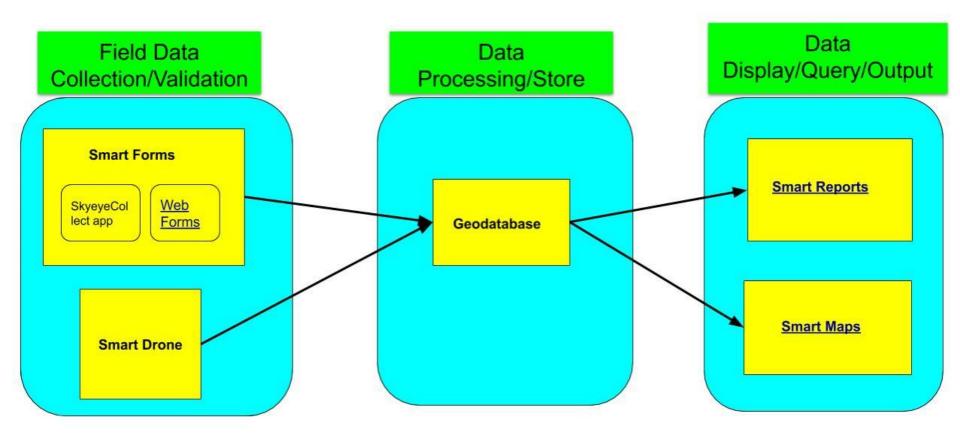
SkyEye Pacific Vision Compasion Solutions

SkyEye Precision Network (SPN)





Smart Tools/Workflow











Small to Large Areas Capture for Monitoring

 Smart drones with various sensors for field data collection e.g Very High Resolution Imagery and Near Infrared Imagery (for vegetation health) with submeter accuracy





SkyEye Pacific Vision Compasion Solutions



Multi-Media/GIS Digital Forms

- Access via SkyEye Collect App or SkyEye Collect Web Forms
- Work offline if no internet access. Save locally and once connected to internet can submit directly into the cloud Geodatabase and expose seamless on Smart Reports and Smart Maps
- Validation for data entry control
- Photos, Audio, Video
- Replace GPS devices for Point, Line, Polygon Collection



Fa'afetai tele lava

Thank You





