



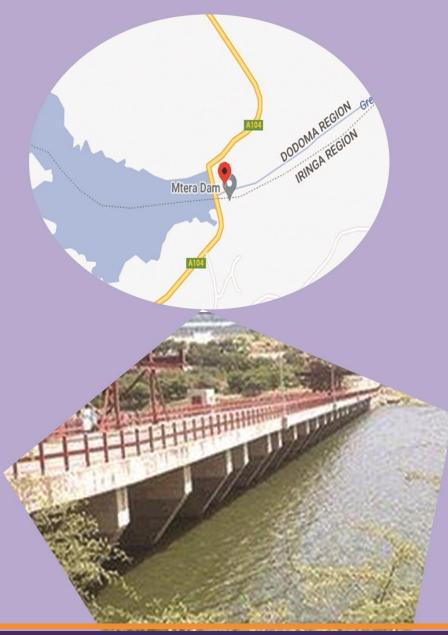
DROUGHT MONITORING WITH LANDSAT-8

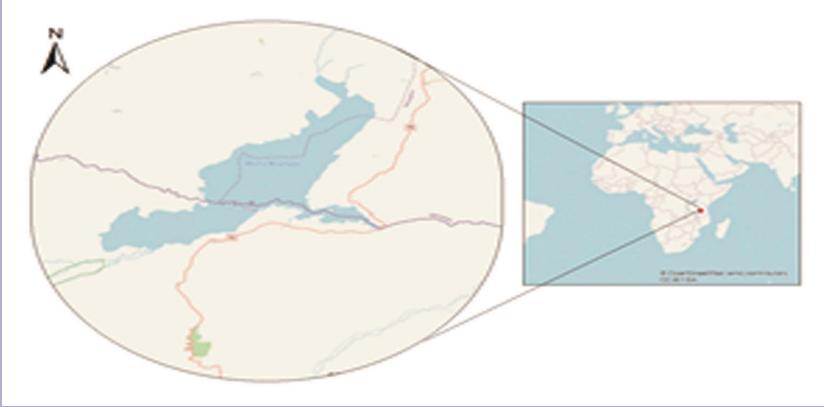
Case Study: Mtera Hydroelectric Dam - Tanzania, 2015-2022

Leon Orotta

BR Real Estate Developers Ltd

STUDY AREA









Mtera Dams

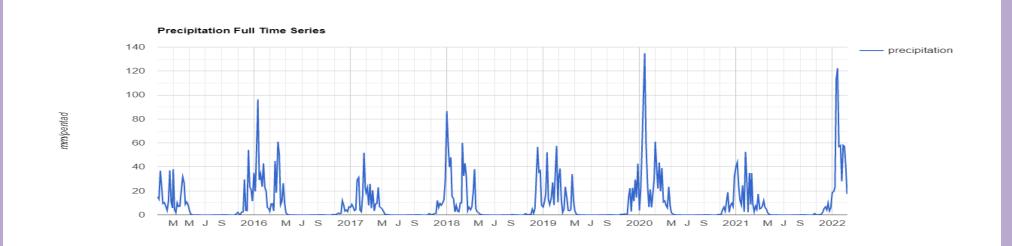
A Rock fill type dam established in 1981
Largest hydro electrical dam in Tanzania
It measures 660 square kilometers (250sq mi)

-It has Capacity of 80 megawatts (110,000 hp).

What is Drought?

Naturally occurring phenomena that exists when Precipitation has been significantly below normal Recorded levels, causing serious hydrological imbalance that adversely affected land resources production systems.

Standard Precipitation Index (SPI) Between Dodoma and Iringa Region (2015 – 2022)




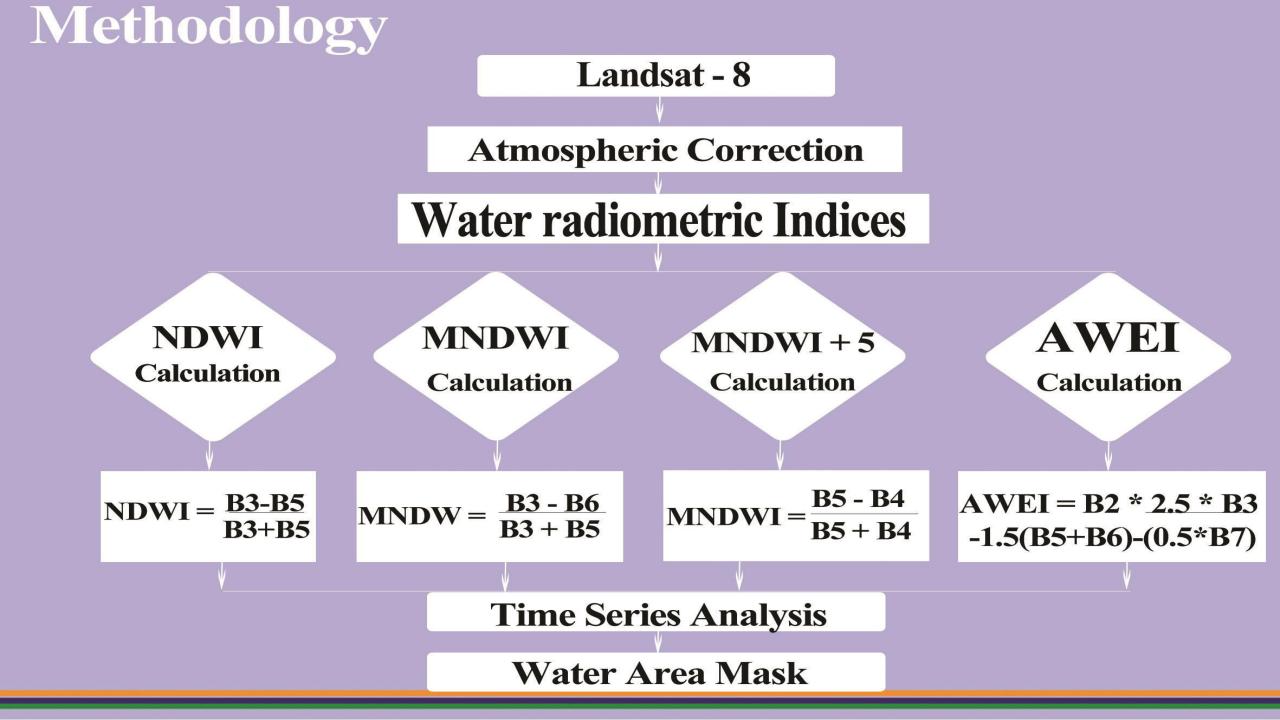
Links: https://code.earthengine.google.com/07891473b52acb273956b9cb320542b3

Objectives of this study -Application of different water radiometric indices over droughty affected area -Assessment of surface water area changes

from Landsat-8 derived water masks

Software and Tools





Result 1

Indices	Category	2015	2016	2017	2018	2019	2020	2021
NDWI	Minimum	- 0.56	-0.54	- 0.56	-0.55	-1	-1	-1
	Maximum	0.244	0.24	0.31	0.23	1	1	1
MNDWI	Minimum	-0.512	-0.46	-0.685	-0.47	-1	-1	-1
	Maximum	0.383	0.42	0.41	0.52	1	1	1
MNDWI + 5	Minimum	-0.201	-0.26	-0.278	-0.21	-1	-1	-1
	Maximum	0.589	0.609	0.627	0.627	1	1	1

Table: Estimated NDWI Values in the Mtera Dam

Result 2 : Water Area Mask



Water Area = 236.24 sq km 2015




Water Area = 556.66 sq km 2016



Water Area = 312.56 sq km 2017



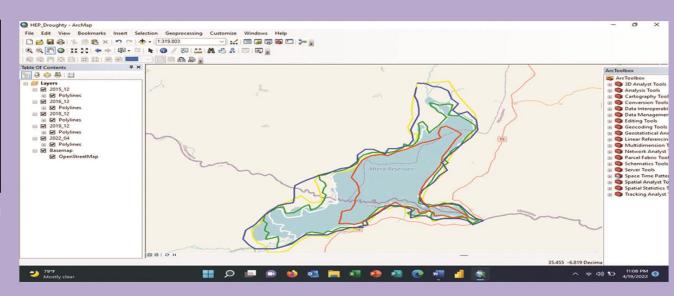
Water Area = 313.16 sq km 2018



Water Area = 351.89 sq km 2019



Water Area = 557.82 sq km 2020



Conclusion

-Remote Sensing of water spectral indices is possible.

-Multiple historical and near real time remote sensing based data provide consistent and large scale coverage to asses past and monitor current meteorological, hydrological and droughts.

Data include: Precipitation, NDWI, MNDWI, ET and Ground estimates

- NDWI and MNDWI can be used to asses water fluctuation of any Dam.
- The BR has been conducting research on how to monitor and report on sustainable Development Goals (SDGs) Indicator 6.6.1 change in the extent of water related ecosystem overtime.



Thank you Leon Orotta Machine Learning Engineer (GIS and Remote Sensing) BR Real Estate Developers LTD Arusha – Tanzania Email: <u>leondorotta@outlook.com</u> <u>survey@brrealestate.co.tz</u> Phone: +255 621328904