



Dr. Mahaman Bachir SALEY

Senior Scientific Officer African Union Commission BachirS@africa-union.org

United Nations/Ghana/PSIPW - 5th International conference on the use of space technology for water resources management ACCRA, GHANA, 10-13 MAY 2022









Brief Presentation of GMES & Africa Support Program

 Contribution of GMES and Africa initiative to support Water Resources Management





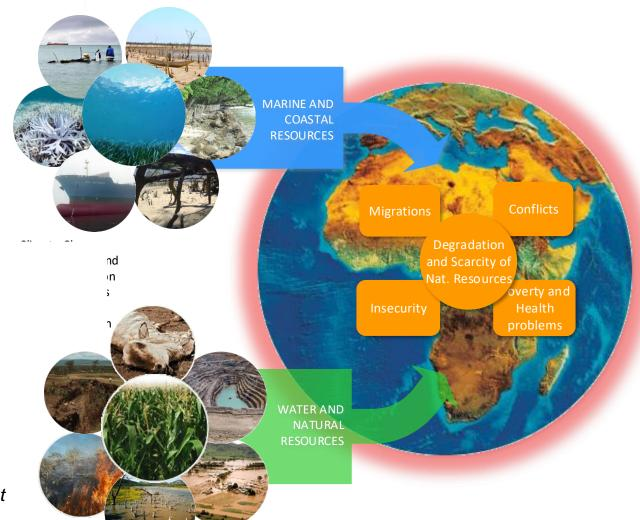




- Agriculture,
 Natural
 Resources and
 Water
- 2. Energy
- 3. Blue Economy
- Digital Infrastructure

Global Challenges

- Climate Change and variability
- 2. Disaster Risk Reduction
- 3. Sustainable Development Challenges
- 4. Deforestation



Rapid Change of the African Global Landscape

- Impressive Economic growth over the last two decades but ... decreasing
- 2. Societal: Masse movements (migration) and growing youth population (60% under 30 year-age)







A JOINT AU-EU INITIATIVE RESULTING FROM A LONG STANDING COOPERATION

GMES and Africa: A UNIQUE HISTORICAL CONTINUITY......



Preparation for the Use of MSG in Africa (PUMA)

African Monitoring of Environment for Sustainable Development (AMESD)

Monitoring For Environment and Security in Africa (MESA)

Global Monitoring for Environment and Security for Africa (GMES)







Objectives of GMES & Africa Support Programme

- Implement the Earth Observation (EO) segment of the African Space Policy and Strategy.
- Enhance long-term strategic cooperation for the integration and deployment of African requirements and needs in Copernicus Services.
- Promote the development of local capacities (institutional, human and technical) for the access and exploitation of EO-based services for sustainable development in Africa.
- Enable the two continents to jointly solve and address specific and global challenges and contribute to the attainment of their overarching development goals that include the AU Agenda 2063.
- Provide policymakers, scientists, businesses and the public with EO services

GMES & AFRICA AT A GLANCE

Based on the

SOUTHERN AFRICA

 CSIR-South Africa SASSCAL Namibia

mandatory principle NORTHERN AFRICA 122 institutions in 47 African countries OSS-Tunisia of consortium. NARSS-Egypt 7 types of institution Regional Organization 3% **WESTERN AFRICA EASTERN AFRICA** CSE-Senegal Public service 58% & SOUTH WEST OF · UoG-Ghana INDIAN OCEAN CSSTE-Nigeria Private Sector 3% ICPAC-Kenya MOI-Mauritius **CENTRAL AFRICA** • RCMRD-Kenya Non Governmental Organization 9% AGEOS AGEOS-Gabon CICOS-Democratic International Organisation 4% Rep. Of Congo SİR

Intergovernmental Organization

Academia

15%

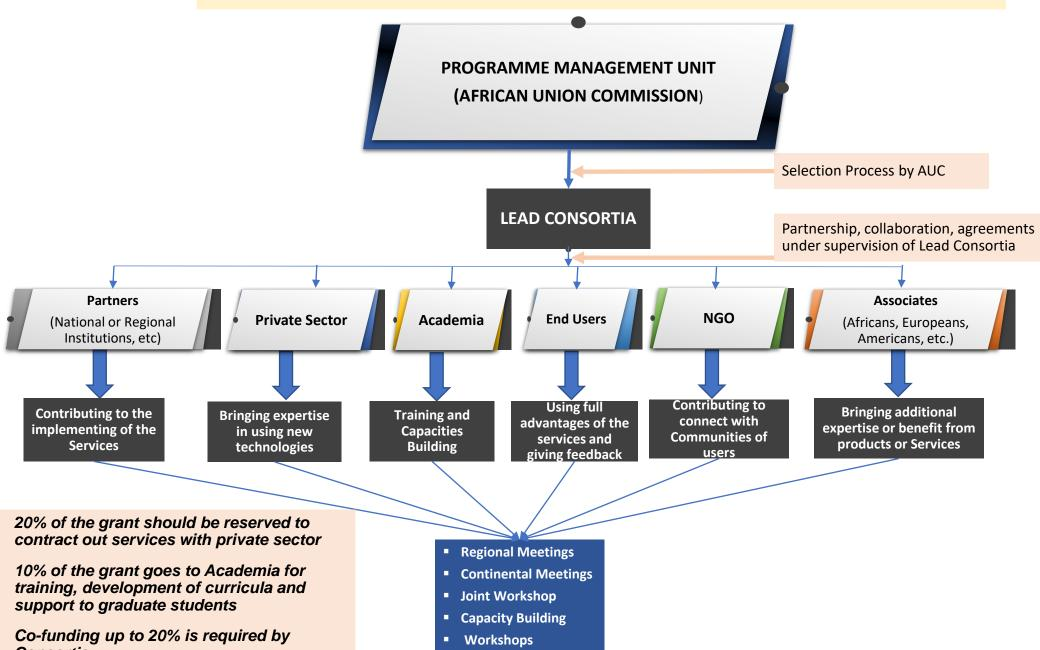
10% 20% 30% 40% 50% 60% 70%

Activities

and

Services

Delivery



Consortia







GMES and Africa Phase 1 - 2: Support Programme (2017 2021; 2021 - 2025)


Natural Resources

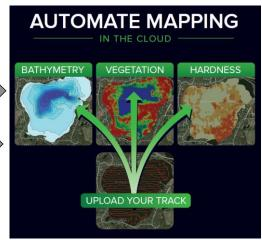
Water Resource

Marine & Coastal Areas

Water, Natural Resources

Marine & Coastal Areas





3 Thematic Areas

2 Services

23 applications







Wide coverage, High frequency of revisit, High spatial resolution, Multi-spectral bands

Using **EO** Data

Radar and Optic Sentinel Images, Global weather data (precipitation, temperature...)















Through EO Infrastructure from AMESD, PUMA, MESA...

- E-Station
- Internet
- EUMETCast
- Copernicus Hubs
- DIAS (Data and Information Access Services)



12 e-Stations delivered (eStations) 48 operators trained



North A.

1 in Algeria (CTS/ASAL)

1 in Egypt (NARSS)

1 in Mauritania (IMROP)

2 in Morocco (CRASTE-LF, UCD)

1 in Tunisia (CNCT)

East A.

1 in Kenya (RCMRD)

1 in Rwanda (RWB)

1 in Tanzania (SOAF)

1 in Nigeria (CSSTE)

West A.

Central A.

1 in Gabon (AGEOS)

Southern A.

1 in South Africa (CSIR)







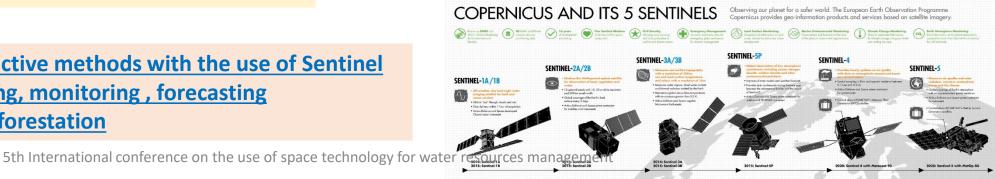
WHAT CAN GMES and Africa Provide?

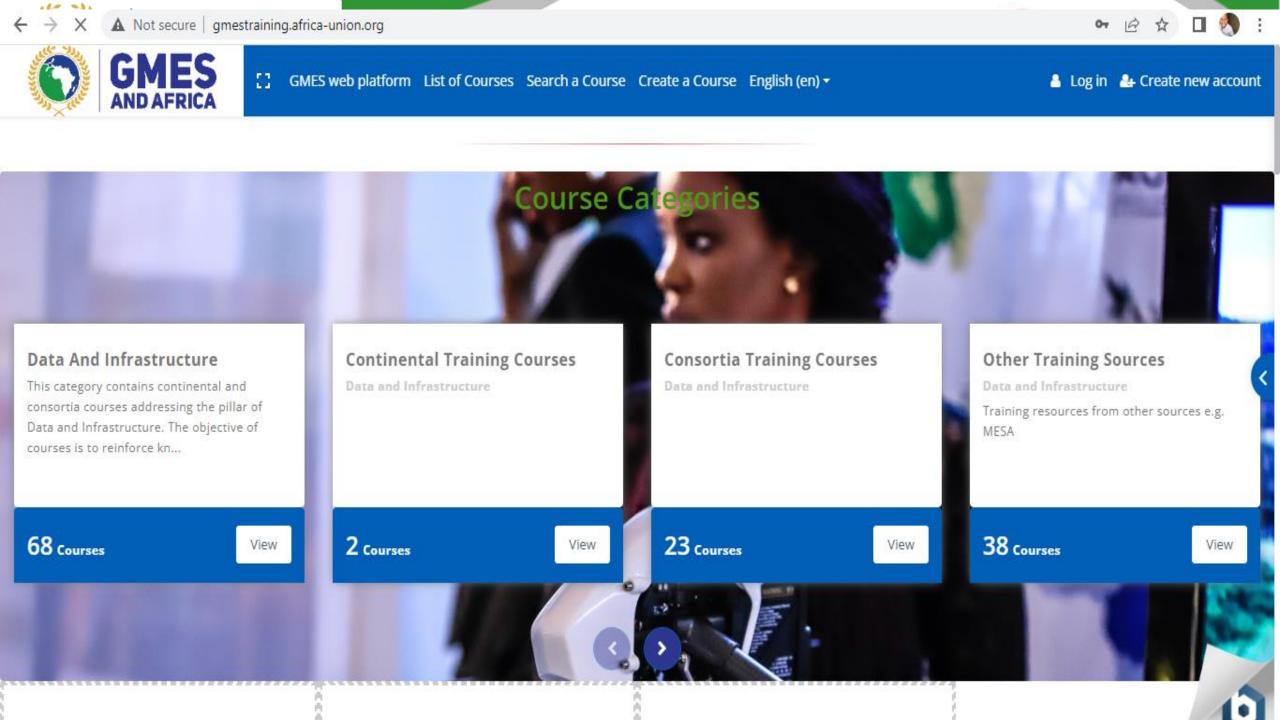
- Full, Free and Open Access to Copernicus Data
- Specifically taking advantage of the high revisit time of Sentinels 5 days for Sentinel 2 to assess, monitor and forecast natural resources including forests in Africa





Provide Cost effective methods with the use of Sentinel data, for Assessing, monitoring, forecasting deforestation/reforestation











the European Union













the European Union









GMES and Africa.... it's a Community

- 12 Consortia AGEOS | CICOS | CSE | CSIR | CSSTE | ICPAC | MOI | NARSS | OSS | RCMRD | SASSCAL | UOG
- 72 partners (Research Centers, Academia, National and Regional Bodies, ...)
- 117 institutions
- 53 Associates (Research Centers, Universities, Private Sector, NGO's...)
- 47 African countries (From the 5 regions: Pan African Programme)
- 5 European countries





The GMES and AFRICA Support Programme Management Unit

AFRICAN UNION COMMISSION

Department of Human Resources, Sciences and Technology

Po Box 3243 | Roosevelt Avenue (Old Airport Area)

| WK21K19

Addis Ababa, Ethiopia

Tel: (+251) 115517700 Fax: (+251) 115517844

Email <u>GMES@AFRICA-UNION.ORG</u>

Websites: <u>WWW.GMES4AFRICA.BLOGSPOT.COM</u>

WWW.AU.INT



