



North Information Control Institute Group Co., Ltd.

## CONTENT

Conclusion 05

Background

02

Control Network Construction of HSR Measurement 04


03 Irregularity Detection of HSR Tracks

Monitoring Deformation of HSR Infrastructure



necessary to apply BDS in HSR measurement.





#### Beidou System

- By 2018, BDS will cover "One Belt And One Road" countries, and complete 35 satellite launch networks around 2020 to provide services for global users.
- In recent years, with the construction and implementation of Beidou foundation enhancement system, BDS already possesses the ability to provide high-precision services in the whole country.

#### HSR in China

- longest, fastest and biggest in the world
- serves in open-air, high operating speed, short skylight time
- intensive periodical fatigue load
- In China, it also has the characteristics of fast construction, diversified infrastructures and long operation time.



## High-Precision Positioning is Important in HSR.

With the continuous development of Internet, information and big data technology, high-precision location information is particularly important in all aspects of railway survey, design, construction, operation and maintenance.





## After investigation, the following three aspects are very urgent.

01

**Monitoring Deformation of HSR Infrastructure** 

02

03

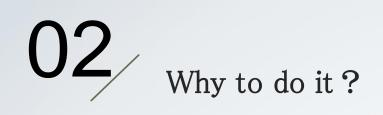
**Irregularity Detection of HSR Tracks** 

**Control Network Construction of HSR Measurement** 



#### Monitoring Deformation of HSR Infrastructure

Why to do it? How to do it? What results have we gained?








HRS serves in open-air. It has salient features of high operating speed, short skylight time , intensive periodical fatigue load and so on.

In order to ensure safety and reliability of HRS, it is necessary to use BDS to monitor the deformation status of its infrastructure with high precision, high automaticity and high stability.









#### **Existing Monitoring Modes**

- Total Station Corner Intersection
- Leveling

Drawbacks:

- Observation Cycle is Long.
- Accuracy is Greatly Impacted by Operators.

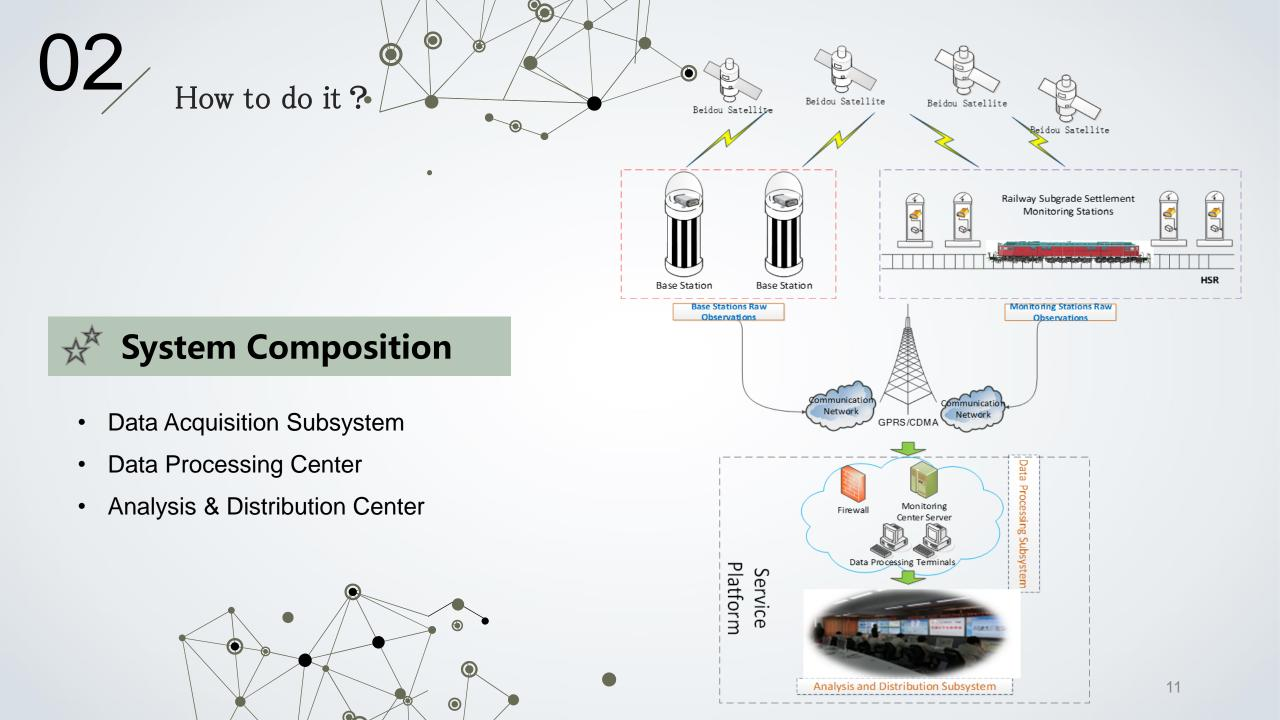
Therefore, the traditional methods become more and more difficult to meet the needs of HSR infrastructure measurement in the aspects of continuity, real-time and automaticity.



#### **Total Station Corner Intersection**



Leveling





System Features





#### **High Stability**

Operate all weather and not subject to climatic conditions and disaster conditions.



#### **Two Monitoring Methods**

Acquire two high-precision monitoring ways, real-time processing and post-processing.



#### **Running Unattended**

System unattended, automatic operation and the operating reliability of more than 99%.



#### **Automatic Alarm**

Real-time display monitoring stations' current state and deformation curves.



#### **High Real-time**

Real-time display monitoring point of the current state and deformation curves.



۲

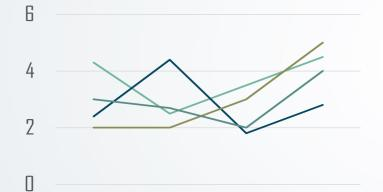
#### **Personalized Management**

Support user rights management, site information management, automatic report generation and other functions.



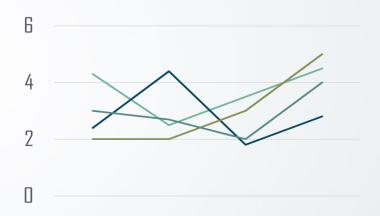


## **Real-time processing**(Instantaneous deformation monitoring)



#### Horizontal direction : 2cm+1ppm Vertical direction : 3cm+1ppm

## **Post-processing** (Gradual deformation monitoring )



Horizontal direction : 2mm+1ppm Vertical direction : 3mm+1ppm





 Subgrade Settlement Monitoring from Lianyungang to Yancheng



 Railway Bridge Deformation Monitoring from Xuzhou to Yancheng



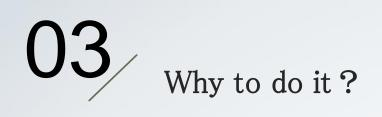
TATA TATA TATA TATA TATA

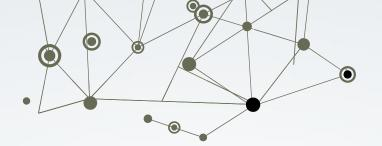


 Slope Monitoring of Passenger Dedicated Line from Beijing to Shenyang

> GNSS Deformation Monitoring Points





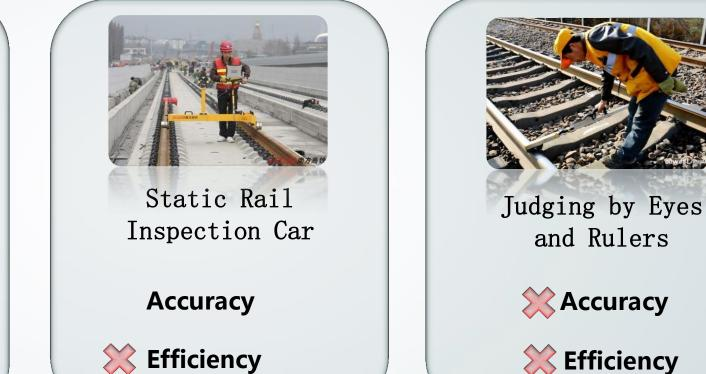


As China's HRS operating speed up to 350km / h, the track foundations need to be very smooth to maintain such high-speed operation. However, in practice, the tracks exist orbital deformation such as deviation from the design value, linear orbit irregularities, curved orbital irregularities.

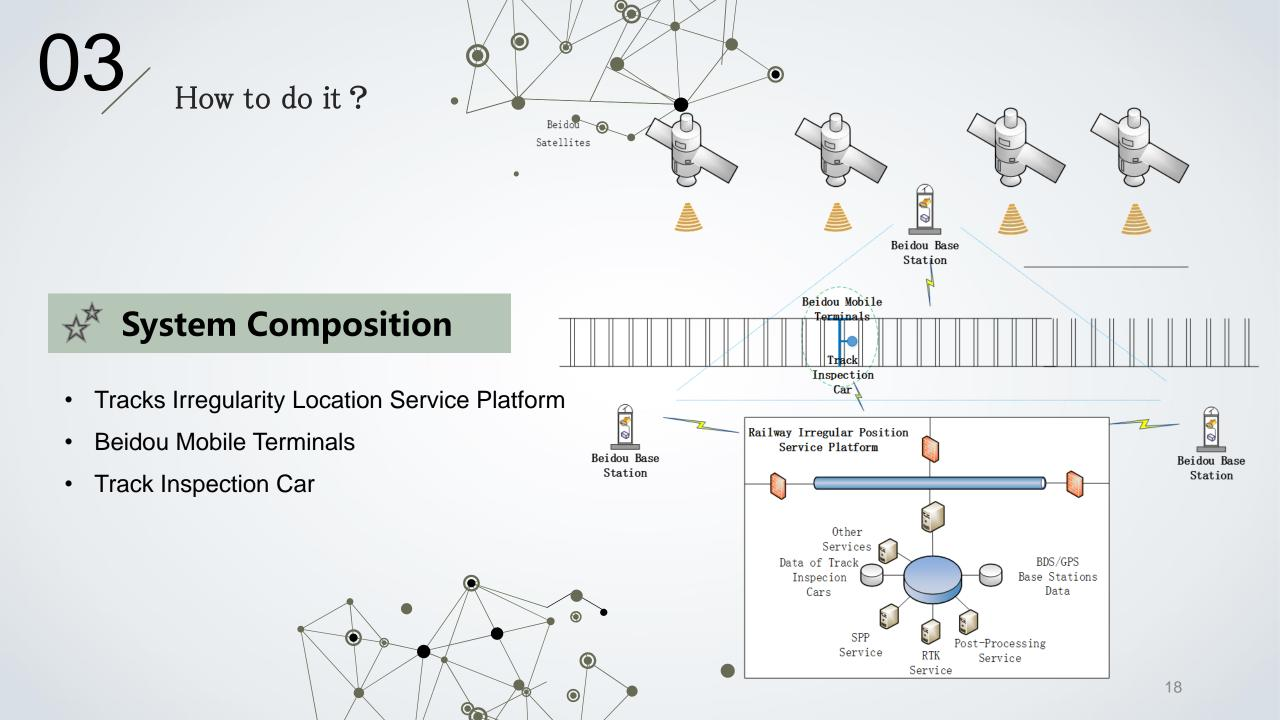
Rail deformation will seriously threaten the operating safety of high-speed trains. Therefore, the detection of rail deformation is of great significance. It's the basic guarantee for the safe operation of trains.







Existing measurement solutions can not meet the requirements of HSR deformation measurement at the same time in **accuracy** and **efficiency**. <sup>17</sup>

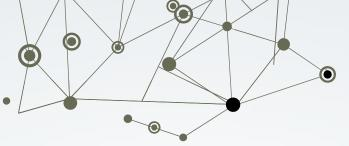




Performance Indicators				
Accuracy		Operating Speed		
Phase Position (Horizontal、Vertical)	±0.5mm			
Line Lateral Deviation	±2.5mm	1000m/h		
Line Longitudinal Deviation	±3.0mm			



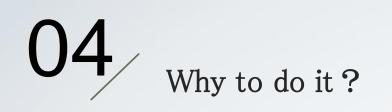




	Track Inspection Car with Total Station	Track Inspection Car with BDS
Measurement Mode	Static Measurement	Static and Dynamic Measurement
Measurement Efficiency	200m/h	1000m/h
<b>Control Points of Rail</b>	Every 50-70m need a pair of CP $III$ control points.	Only need a small amount of reference stations and the coordinates can be automatically calibrated.
Influence by Environment	Seriously	Almost unaffected
Margin Error	Existing	Nonexistent
Professional Degree of operators	High	Low
Fieldwork workload	large	small
Indoor workload	Very Simple	Simple
Whether to complete the tunnel measurement	Yes	Needed to Combine Other Sensors
		20

# Control Network Construction of HSR Measurement

Why to do it? How to do it? What results have we gained?







**Construction Stage** 



**Operation & Maintenance Stage** 

Three Stages of Control Network Construction of HSR :

- Survey
- Construction

۲

• Operation & Maintenance

Survey control network, construction control network and operation & maintenance control network should use **the same basic plane control network and basic elevation control network**.

BDS high-precision positioning services can **support the three networks integration and provide an accurate and stable measurement standards** for HSR measurement.



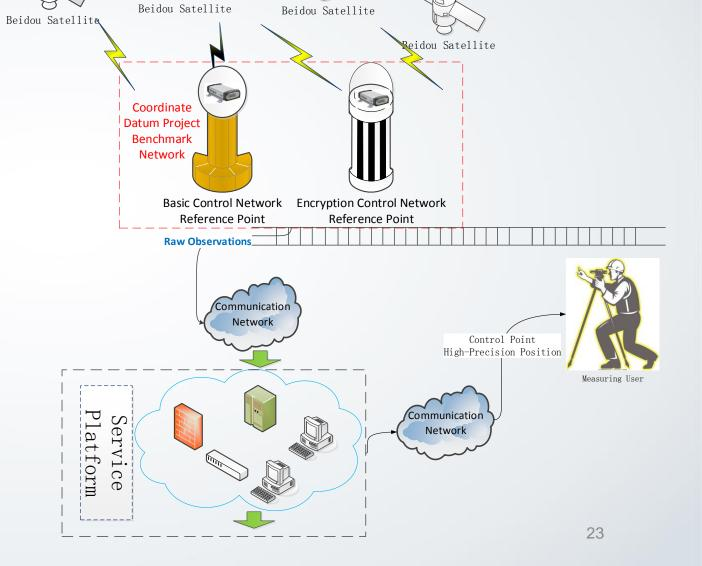


- The control network reference points
- The control network reference points


 $\bigcirc$ 

• The service platform

0



 $\mathbf{O}$ 



Unmanned automatic maintenance of the measurement control network's control points is realized.



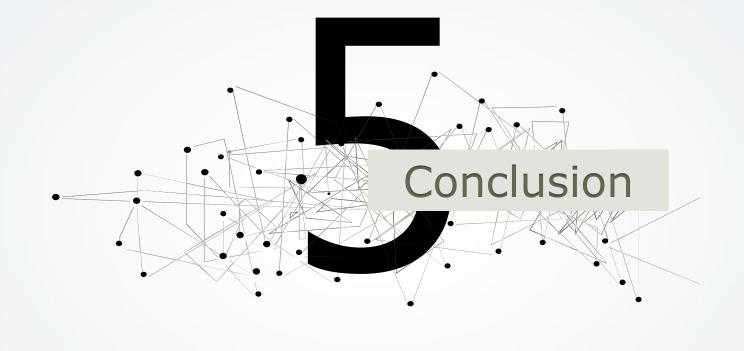
Significantly improve the work efficiency of all stages of measurement.




Control network's control points provide a benchmark for HSR automated deformation monitoring based on Beidou in operating duration.



It can provide the analysis and judgment basis for the whole settlement of HSR.







Beidou based high-speed railway industry in the application of unprecedented changes in highspeed rail survey and design, construction and operation and maintenance and other aspects of space-time information perception methods and data acquisition model. BDS will play an important role in the rapid development of automation and intelligence in China's HSR.

## Thank You !