# **Coverage and Applications of GIS Support to UNHCR Operations in Africa** A #18% 1 UNHCR

# UNHCR open data (HQ)

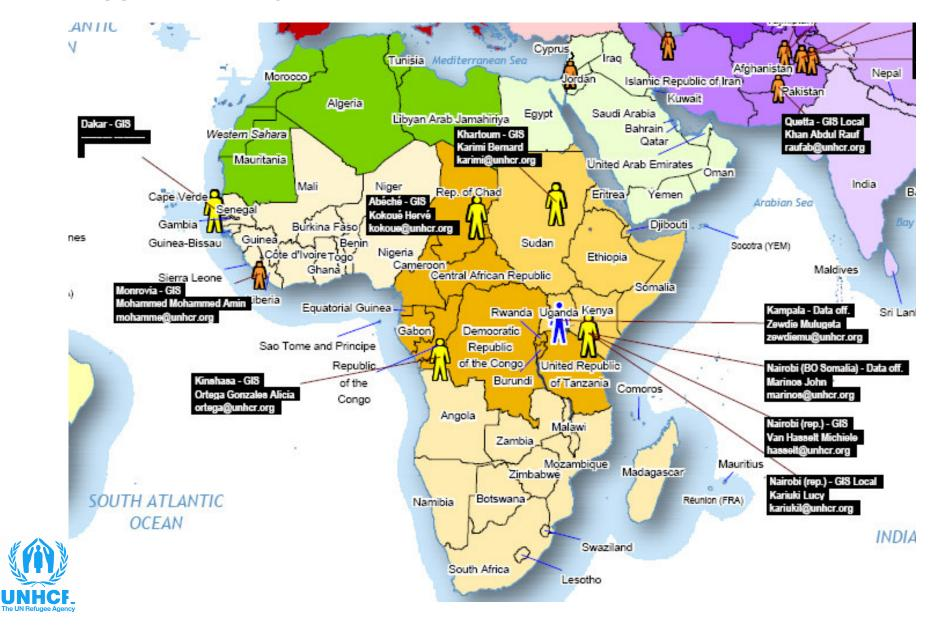
• GeoData

- ...

- Office location
- Refugee camp/site/settlement location
- Site/Camp mapping
- Project location
- Geo-visualisation of:
  - Annual statistics and biodata profiling
  - Standards and indicators
  - Health Information
  - Logistic and stock management
  - Telecommunication and security



#### GIS Support Coverage (UNV and JPOs)



# **Regional Support from Nairobi**


Regional Inter-Agency Information Management Working Group (lead by OCHA)

Partnerships with regional centres (e.g. RCMRD, Google-Nairobi)



#### www.depha.org

#### Luc St-Pierre stpierre@unhcr.org



DEPHA provides geographic information data and services for the Horn of Africa region countries including Djibouti, Ethiopia, Eritrea, Kenya, Uganda, Sudan and Somalia. DEPHA was launched in 2002 to meet the strategic and emergency planning needs of the humanitarian and development community in this region.

The UN Refugee Agency

# Democratic Republic of Congo



Cluster Logistique Programme Alimentaire Mondial

Immeuble Losonia – La Gombe / Kinshasa



# RGC Référentiel Géographique Commun Compte rendu du 33<sup>ème</sup> groupe de travail

28 août 2008, 14:30 – 17:00 Xavier Blaes (coordinateur SIG) – Gilles Martin





#### Sudan

Sudan Information Management Working Group (IMWG) INFORMATION SHARING PROTOCOL

Chad (see camp maps)



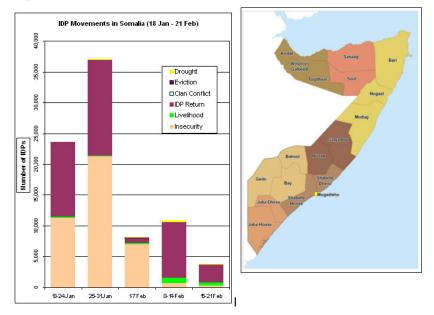
#### Somalia

# **Protection Cluster Update**

27 February 2009

IASC Somalia, Population Movement Tracking (PMT), Protection Monitoring Network (PMN)

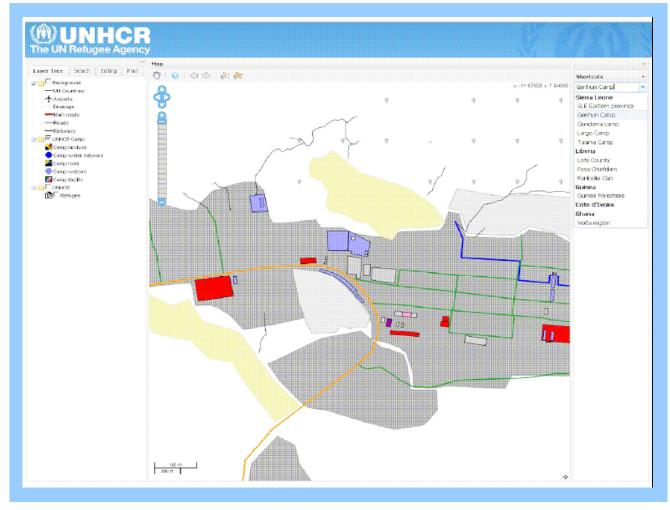
This update highlights key population displacement trends and human rights violations reported in Somalia during the last week. Incidents reported in this update are not exhaustive, nor do they pretend to amount to legal proof required by national or international legal mechanisms. Rather, they are intended to highlight credible reports of abuses taking place in order to trigger action by the international community and concerned national authorities...





# Large scale data

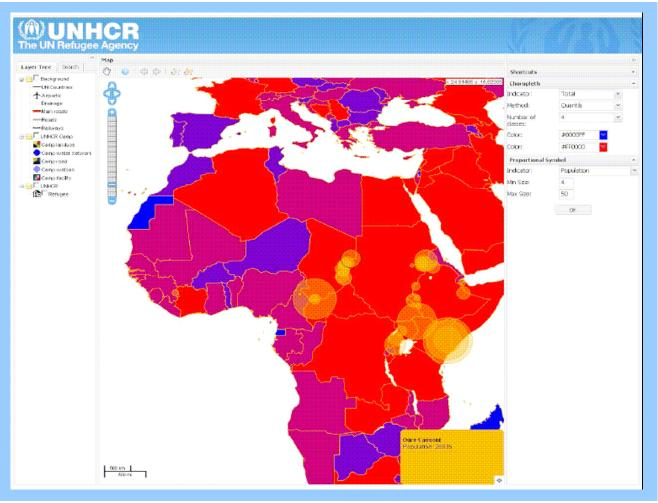
- standardized
- maintained up-to-date
- streamlined





# Analysis

- population statistics
- visualization project





# A connected Web-GIS

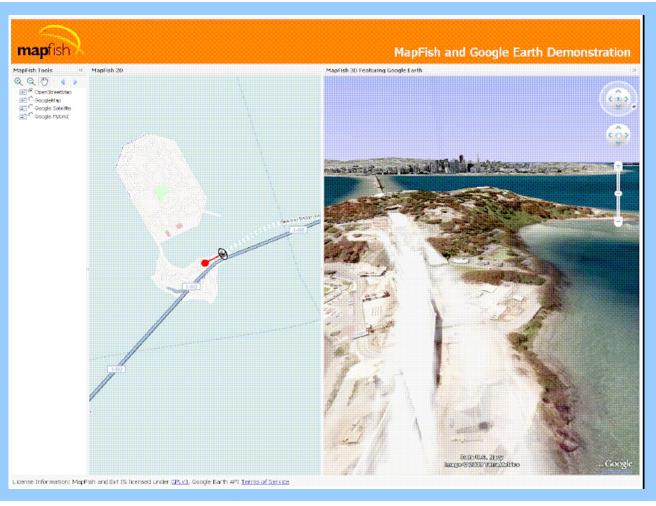
- WFS for imagery
- WFS for core datasets
- 3D globe
- ...





# Things to come

- visualisation
- more WFS (2 ways)
- open source community
- UNSDI Model?





## User support

• ...

- GeoPortal Learning Corner
- multi-lingual screencasts
  - **UNHCR APPLICATION TITL** The UN Refugee Agency Мар < Close 3 0 4 0 1 0 0 x: 86.78516 y: 27.3125 Jan Maye send (NOR) Faeroe Islan > 1. Introductory video Bermuda (GBR) Banamas ize Antigua and Barbuda Cape-Vero Select your Video nd Tobago Guine \*Review time Equator 6. 3. CAMP MAP Seychelles Mauritius Nepal French Southern (Islands (Malvinas) Falk Refugee & refugeelike: 130680 2000 http://en.wikipedia.org/wiki/Choropleth\_map 01:40/0 HELP http://prod-unhcr.camptocamp.net - Copyright UNHC

