

Evolving International Regulation on Satellite Services

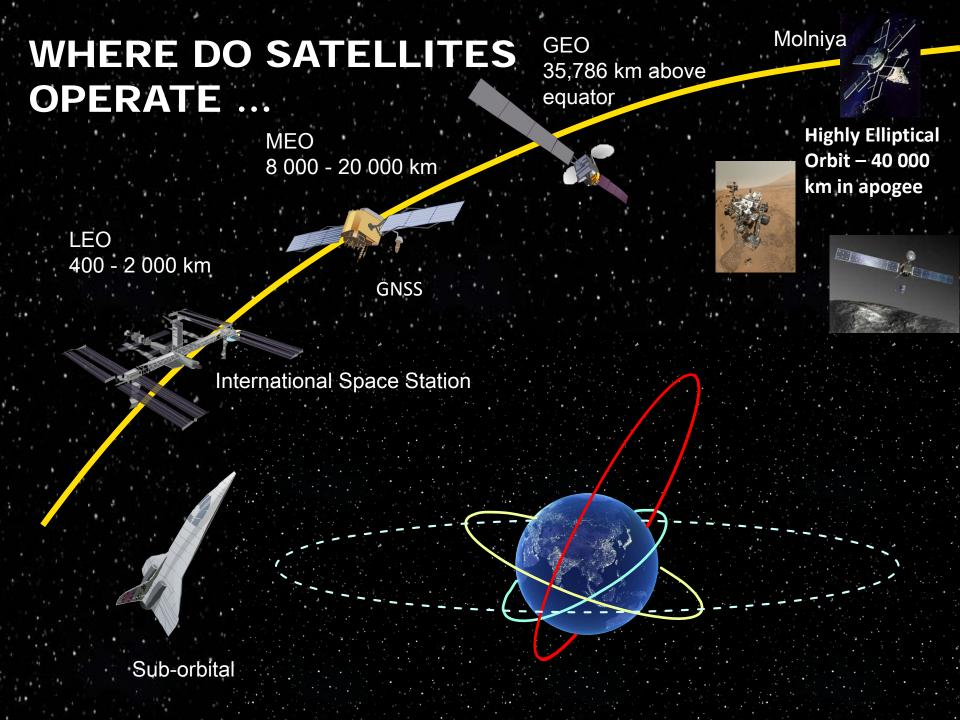
Mitsuhiro Sakamoto

Radiocommunication Bureau
International Telecommunication Union

Inter-Agency Meeting on Outer Space Activities 2017

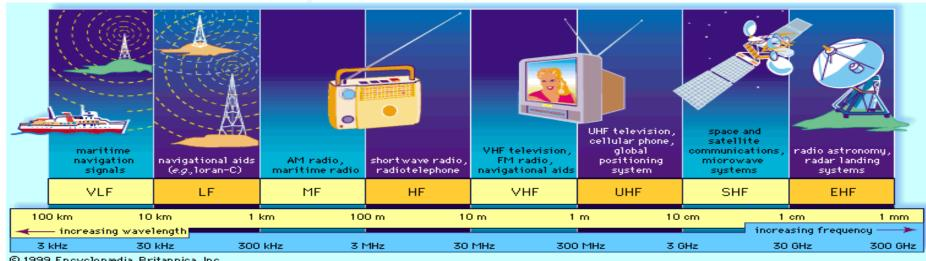
IMPORTANCE OF SATELLITE





FREQUENCY SPECTRUM

Limited natural resource




© 1999 Encyclopædia Britannica, Inc.

1.467 GHz	1.518 GHz	1.97 GHz	3.4 GHz	10.7 GHz	17.3 GHz
to 1.492 GHz	to 1.675 GHz	to 2.69 GHz	to 7.025 GHz	to 14.5 GHz	to 30 GHz
Satellite Audio Broadcasting to fixed and mobile units	Civilian Mobile- Satellite Services (two- way)	Satellite television & radio broadcasting to mobiles + two- way mobile services	Fixed-Satellite television, & data services (including broadcasting)	Fixed-Satellite television & data services (including broadcasting)	Fixed-Satellite television & data services (including broadcasting)

ITU CONSTITUTION (Art.1)

ITU shall effect allocation of bands of the radio-frequency spectrum, the allotment of radio frequencies and the registration of radiofrequency assignments and, for space services, of any associated orbital position in the geostationary-satellite orbit or of any associated characteristics of satellites in other orbits, in order to avoid harmful interference between radio stations of different countries





RADIO REGULATIONS

- Intergovernmental Treaty governing the use of spectrum/orbit resources by administrations
- Define the rights and obligations of Member
 States in respect of the use of these resources
- Recording of a frequency assignment in the Master Register (MIFR) provides international recognition



WRC-15



2 - 27 Nov 2015

Geneva

3275 Participants

162 Member states130 other entities

40 Topics

678 Documents

2888 proposals2/3 common proposals(regional or multi-countries)



WRC-15 results for space services

New frequency bands for space services to increase capacity and accommodate new applications

- > 13.4-13.65GHz in R1 for FSS downlink
- > 14.5-14.75GHz 30 countries in R1&2 for <u>FSS</u> uplink
- > 14.5-14.8GHz 9 counties in R3 for FSS uplink
- > 7375-7750MHz downlink for MMSS
- > 7190-7250MHz uplink for **EESS**
- > 9200-9300MHz, 9900-10000MHz and 10-10.4GHz for <u>EESS</u> (active)



7375-7750/8025-8400 MHz for maritime-mobile satellite

TO STATE OF THE PARTY OF THE PA

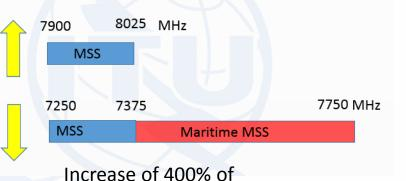
agenda item 1.9.2

Background

spectrum shortfall for current and future applications in 7/8GHz

Results of WRC-15

- New allocation to MMSS in 7 375 7 750
 MHz in the space-to-Earth direction
- No allocation for uplink in 8025-8400 MHz (traffic demand in uplink is much less and sharing with incumbent services is difficult)



spectrum in the downlink!

Conditions of utilization

- Limited to GSO
- Earth stations in MMSS shall not claim protection, nor constrain use of fixed and mobile stations, except aeronautical mobile. **5.43A** does not apply.

Implications

 Additional bandwidth for downlink data transmissions of the next-generation satellites in the MMSS



WRC-15 results for space services

Change of conditions for use to <u>facilitate the</u> <u>use</u> of the band

- ➤ Primary allocation of FSS for feeder link of N-GSO MSS in 5091-5150MHz without any time limitation
- > Extension of use of <u>smaller antenna for ESV</u> in 5925-6425Hz
- ➤ Removal of 5km distance limitation for Extra Vehicular Activities in 410-420MHz
- Extension of the possibility offered for ESIM in all Regions in 19.7-20.2 GHz and 29.5-30 GHz



Earth Stations in Motion (ESIM)

Background

 5.526 provides conditions for ESIM communications with GSO FSS space stations in 19.7-20.2 GHz and 29.5-30 GHz in Region 2 as well as 20.1-20.2 GHz and 29.9-30 GHz in Regions 1 and 3.



Results of WRC-15

- New 5.527A and new Res. 156 to set conditions for ESIM communication with GSO FSS space stations in 19.7-20.2, 29.5-30.0 GHz in all Regions
- This Res. complements the possibility offered for ESIM by **5.526** in the bands 19.7-20.2 GHz and 29.5-30 GHz in Region 2 and in bands 20.1-20.2 GHz and 29.9-30 GHz in Regions 1 and 3.

Implications

 Increased use and further development of ESIM in the frequency bands 19.7-20.2 and 29.5-30.0 GHz in all Regions with sufficient protection to other GSO satellite networks and terrestrial services



Agenda for the 2019 World Radiocommunication Conference to meet future demand





Broadband applications to be shared with space services (WRC-19 agenda items 1.13 and 1.14)

The following bands will be studied with a view to an **IMT-2020** identification:

- 24.25 27.5 GHz
- 37 40.5 GHz
- 42.5 43.5 GHz
- 47 47.2 GHz
- 50.4 52.6 GHz

- 31.8 33.4 GHz
- 40.5 42.5 GHz
- 45.5 47 GHz
- 47.2 50.2 GHz
- 66 76 GHz



- 81 86 GHz
- ► Res. 238 (WRC-15)

Studies for considering appropriate regulatory actions for HAPS*, within existing FS alloc. at 47.2-47.5, 47.9-48.2 & 31.0-31.3**/27.9-28.2** GHz

(**outside Reg. 2, +5 ADMs @6.5/6.5 MHz) <u>or</u>

study new bands: 38-39.5 GHz & 21.4-22*** & 24.25-27.5*** GHz (*high-altitude platform stations (HAPS); *** in Region 2)

► Res. 160 (WRC-15)

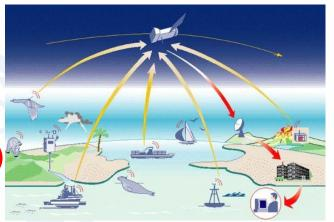


Science issues (WRC-19 agenda items 1.2, 1.3 and 1.7)

Studies to consider in-band power limits for earth stations in MetSat & EESS @ 401-403 MHz for DCS* and in the MSS @ 399.9-400.05 MHz

► Res. 765 (WRC-15)

Studies to consider possible upgrading of the 2^{ndary} MetSat (s-E) allocation to 1^{mary} status & a possible 1^{mary} EESS (s-E) allocation @ 460-470 MHz for DCS



► Res. 766 (WRC-15)



Study spectrum needs for **TT&C** in the **SOS** for non-GSO satellites with <u>short duration missions</u> & consider, if necessary, new SOS allocations

► Res. 659 (WRC-15)

^{*} Data Collection Systems (DCS) are used to monitor and predict climate change, monitor oceans, weather and water resources, weather forecasting and assisting in protecting biodiversity, improving maritime security


Satellite issues (WRC-19 agenda items 1.4, 1.5, 1.6 & 7)

Consider results of studies on review, and possible revision if necessary, of RR App. 30 Annex 7 limitations, incl. orbital position limitations

Res. 557 (WRC-15)

Studies to consider the use of the bands 17.7-19.7 GHz (s-E) and 27.5-29.5 GHz (E-s) by earth stations in motion communicating with GSO space stations in the FSS and take appropriate action

Res. 158 (WRC-15)



Studies on development of a regulatory framework for non-GSO FSS systems that may operate in the bands 37.5-39.5 GHz (s-E), 39.5-42.5 GHz (s-E), 47.2-50.2 GHz (E-s) and 50.4-51.4 GHz (E-s)

► Res. 159 (WRC-15)



Satellite Regulatory issues

► Res. 86 (Rev.WRC-07)



Other ITU-R Studies for WRC-19 (WRC-19 agenda item 9.1)

4			
EWY .	9.1.1	Res. 212 – (Rev.WRC-15)	Terrestrial & Satellite components of IMT co-existence & compatibility @1885-2025 & 2110-2200
Em Em	9.1.2	Res. 761 -	IMT and BSS sound @ 1452-1492 MHz in Regions 1 and 3
W.	9.1.3		Technical/Operational/Regulatory studies for new N-GSO Sat. in "C-Band" allocated to FSS
E WY	9.1.4	Res. 763 – (WRC-15)	Stations on board sub-orbital vehicles
,	9.1.5		IbR* of Rec. ITU-R M.1638-1 & M.1849-1 (MS(RLAN)@5GHz & new radar characteristics)
	9.1.6	Res. 958 – (WRC-15)	1) Urgent studies on Wireless Power Transmission (WPT) for electric vehicles
W The second	9.1.7		2) Managing unauthorized operations of Earth Station terminals
. 4	9.1.8		3) Narrowband & BB machine-type communication infrastructures
ZMZ.	010	Res. 162 -	FSS needs @ 51.4-52.4 GHz

(WRC-15)

* Incorporation by Reference



Overview of the ITU-R Calendar towards WRC-19

Year	January – March	April – June	July – September	October – December	
2015	CPM15-2	Last meetings of the Responsible	e Groups WS on WRC-15	RA-15 WRC-15 CPM19-1	
2016	WP 5D (1 st)	WPs 7B & 7C (1st) WP 4C+WP 4A (1st) WPs 5A, 5B & 5C (1st) TG 5/1 (1st) WPs 1A & 1B (1st) WP 5D (2nd)	CPM-19 Steering	WP 5D (3 rd) WPs 7B & 7C (2 nd) WPs 5A, 5B & 5C (2 nd) WPs 1A & 1B (2 nd)	
2017	WP 5D (4 th)	WPs 7B & 7C (3 rd) WP 4C+WP 4A (3 rd) TG 5/1 (2 nd) WPs 5A, 5B & 5C (3 rd) WPs 1A & 1B (3 rd) WP 5D (5 th)	[TG 5/1 (3 ¹	WP 5D (6 th) WP 4C+WP 4A (4 th) WPs 7B & 7C (4 th) [WPs 5A, 5B & 5C (4 th)] [WS on WRC-19] [WPs 1A & 1B (4 th)]	
2018	[Responsible Groups Meetings] [TG 5/1 (4 th)]	[Responsible Groups Meetings] [TG 5/1 (5 th)]	[TG 5/1 (6 th)] [Responsible Groups Meetings] CPM-19 Managent Team	Manag ^{nt} [VV3 GII VVKC-19]	
2019	CPM19-2	[Last meetings of the Responsible Groups] [WS on WRC-19] RA-19 WRC-19			

[...] = planned meetings

WS on WRC-19 = ITU Inter-regional Workshop on WRC-19 Preparation

Up-to-date information online at: <u>www.itu.int/en/events/Pages/Calendar-Events.aspx?sector=ITU-R</u>

17