

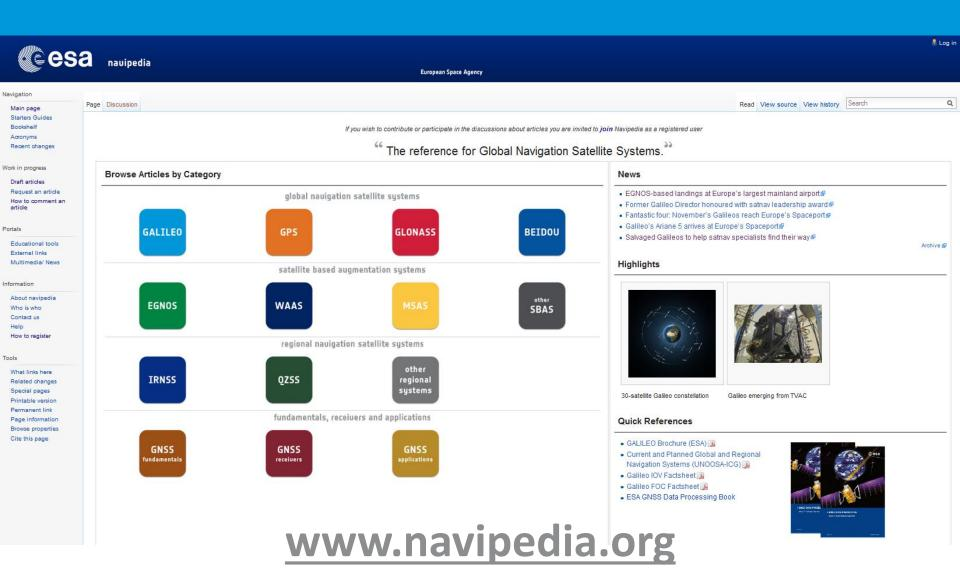
The Status of NAVIPEDIA

J. Ventura-Traveset, R. Lucas

ICG 11, WG-C on Information Dissemination and Capacity Building Sochi, 8 November 2016

NAVIPEDIA: the GNSS wiki





ESA UNCLASSIFIED - For Official Use

NAVIPEDIA: Mission



- The current GNSS international scenario is very dynamic (GPS modernisation, Glonass modernisation, Galileo, COMPASS, QZSS, IRNSS, new SBASs, ...). It is then difficult to keep track of the latest evolutions and books on GNSS are rapidly outdated and incorrect information is scattered over the internet.
- In this context, NAVIPEDIA is launched by ESA aiming at <u>having</u> a <u>single entry point GNSS educational portal</u> (or wiki) to support the transfer of GNSS know-how providing a common, complete and trustable compilation of reference updated knowledge in GNSS.
- NAVIPEDIA is conceived as a collaborative GNSS on-line encyclopedia with the objective to foster the transfer of knowledge in the field of GNSS.
- NAVIPEDIA is an ESA initiative in the context of the EGEP ESA
 Program freely accessible to the public



ESA UNCLASSIFIED - For Official Use

NAVIPEDIA: Users



NAVIPEDIA potential users include:

GNSS-related institutions;

GNSS industries and involved professionals;

GNSS present and potential future users;

GNSS present and potential future service providers;

Academic environment (i.e. Educators and students; Universities and Schools);

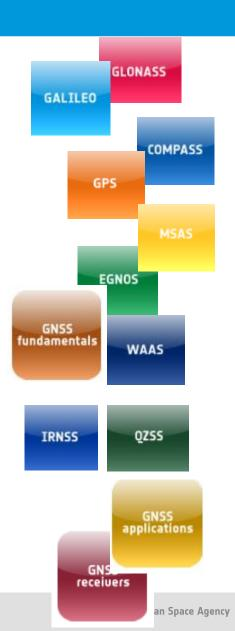
The general public interested on GNSS.

In order to cover these different needs, all articles in NAVIPEDIA have been **categorized in three different levels**:

Basic – aiming at the general public without technical knowledge of GNSS

Medium – aiming at students, scholars and professionals seeking detailed technical information

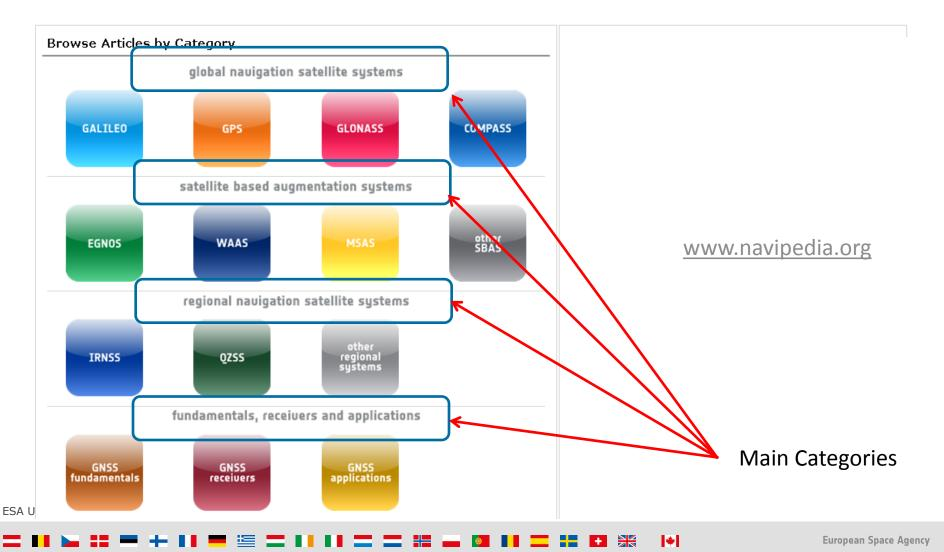
Advanced – aiming at scholars and GNSS professionals seeking very detailed technical knowledge on specific aspects of GNSS technology



NAVIPEDIA: ORGANISATION



The reference for Global Navigation Satellite Systems.



NAVIPEDIA: ORGANISATION



Pages in category "Fundamentals"

The following 181 pages are in this category, out of 181 total.

Α

- ARAIM
- Accuracy
- · AltBOC Modulation
- · An intuitive approach to the GNSS positioning
- Antenna Phase Centre
- Antisymmetric Sequences
- · Atmospheric Effects Modelling
- · Atmospheric Refraction
- Atomic Time
- Autocorrelation & Power Spectral Density
- Availability

В

- Bancroft Method
- Best Linear Unbiased Minimum-Variance Estimator (BLUE)
- Binary Coded Symbols (BCS)
- Binary Offset Carrier (BOC)
- Binary Phase Shift Keying Modulation (BPSK)
- Block-Wise Weighted Least Square

C

- CBCS Modulation
- CDMA FDMA Techniques
- CEP to ITRF
- COMPASS Signal Plan
- Carrier Phase Ambiguity Fixing
- · Carrier Phase Cycle-Slip Detection
- Carrier Phase Wind-up Effect
- Carrier phase ambiguity fixing with three frequencies
- Carrier phase ambiguity fixing with two frequencies
- Carrier-smoothing of code pseudoranges
- Cartesian and ellipsoidal coordinates
- Celestial Ephemeris Pole
- ES. Clock Modelling
 - Code Based Positioning (SPS)
 - Code and Carrier Based Positioning (PPP)

G cont.

- GALILEO Navigation Message
- GALILEO Signal Plan
- GBAS Fundamentals
- · GBAS Standards
- GBAS Systems
- GLONASS Navigation Message
- · GLONASS Satellite Coordinates Computation
- GLONASS Signal Plan
- GNSS Augmentation
- GNSS Basic Observables
- GNSS Broadcast Orbits
- GNSS Interference Model
- GNSS Measurement features and noise
- GNSS Measurements Modelling
- GNSS Modulation Schemes
- GNSS Performances
- GNSS Satellites Orbit
- GNSS signal
- · GNSS systems description
- . GPS C1, P1 and P2 Codes and Receiver Types
- GPS Navigation Message
- GPS Signal Plan
- · GPS and Galileo Satellite Coordinates Computation
- Gaussian Minimum Shift Keying (GMSK)
- Generic BCS Signals
- Geometric Range Modelling
- Ground-Based Augmentation System (GBAS)

н

Hard Limiting

- ICRF to CEP
- IRNSS Signal Plan
- Instrumental Delay
- Integrity

P cont.

- Power Spectral Density of Sine-phased BOC
- Power Spectral Density of the AltBOC Modulation
- Power Spectral Density of the CBCS Modulation
- Precise GNSS Satellite Coordinates Computation
- Precise Point Positioning
- Precise modelling terms for PPP
- Principles of Compatibility among GNSS
- Principles of Interoperability among GNSS

- OZSS Signal Plan
- Ouadrature Product Sub-carrier Modulation

- RAIM
- RAIM Algorithms
- RAIM Fundamentals
- RTK Fundamentals
- RTK Standards
- RTK Systems
- Real Time Kinematics
- Receiver Antenna Phase Centre
- Receiver noise
- Reference Frames in GNSS
- Reference Systems and Frames
- Regional Datums and Map Projections
- Relativistic Clock Correction
- Relativistic Path Range Effect

S

- SBAS Fundamentals
- SBAS General Introduction
- SBAS Standards
- SBAS Systems
- Satellite Antenna Phase Centre

NAVIPEDIA: Article example



Publication

Log in



6 References

Credits

European Space Agency

Navigation Read View form View history Go Search Page Discussion Main page If you wish to contribute or participate in the discussions about articles you are invited to join Navipedia as a registered user Recent changes Bookshelf **MBOC Modulation** Work in progress Draft articles **fundamentals** Contents [hide] Request an article 1 MBOC modulation definition and analysis How to comment an article 2 Implementing MBOC MBOC Modulation 3 On MBOC and Antisymmetric sequences J.A Ávila Rodríguez, 4 MBOC Tracking Sensitivity Portals University FAF Munich, Author(s) 4.1 Code Tracking Sensitivity Educational tools 4.1.1 Effect of longer integrations on code tracking sensitivity Germany. External links 4.1.2 Signal structure and DLL code tracking error Advanced Level 4.1.3 Signal structure and DLL sensitivity Year of 5 MBOC Interference with other GNSSes 2011

MBOC modulation definition and analysis

Nearly twenty months after the EU and the US signed the Agreement on the Promotion, Provision and use of Galileo and GPS Satellite-Based Navigation Systems and Related Applications an optimized signal waveform named MBOC (Multiplexed Binary Offset Carrier modulation) was proposed by a common group of experts of the EU and US for GPS L1C and Galileo E1 OS [G.W.

Hein et al., 2006a^[1], [G.W. Hein et al., 2006b^[2] and [J.-A. Avila-Rodriguez et al., 2006d^[3].

Except for the fact that the CBCS definition requires Interplex to multiplex all the signals, the MBOC modulation can be seen a particular case of the CBCS solution where the BCS sequence adopts the known sine-phased BOC-like form. In this sense, MBOC(6,1,1/11) could also be expressed as CBCS([1,-1,1,-1,1,-1,1,-1,1,-1,1,-1],1,1/11) if the requirement on the Interplex Multiplexing were abandoned. The main objective of the common GPS and Galileo signal design activity was that the PSD of the proposed solution would be identical for GPS L1C and Galileo E1 OS when the pilot and data components are computed together. This assures a high interoperability between both signals. This normalized (unit power) nower spectral density. specifi Speakers (ADD)

Information

About navipedia Who is who Contact us How to register

Toolbox

What links here Related changes Special pages Printable version

NAVIPEDIA: Access to a large number of Education material on GNSS



ESA NAVIPEDIA allows also to access a large number of educational material produced by ESA, among which:

- Access on line to the ESA ESA GNSS Data **Processing Book** - TM-23: this two-volume book contains a self-learning course and software tools aimed at providing the necessary background to start work in an operative way in GNSS navigation.
- **GLAB tool** which performs precise modeling of GNSS observables (pseudorange and carrier phase
- SBAS dedicated education tools:
 - SBAS Simulator
 - SBAS teacher SBAS mentor
 - SiSnetl ab
 - FGNOS toolkit



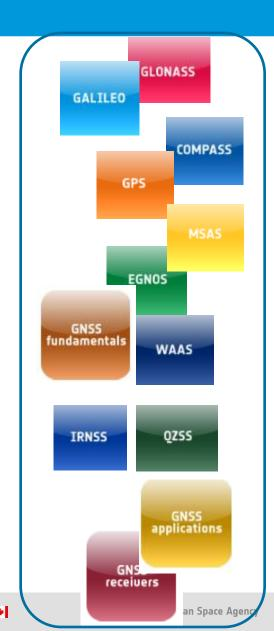
www.asa.int

ESA UNCLASSIFIED - For Official Use

NAVIPEDIA: Status



- In line with ICG2012 recommendation on NAVIPEDIA, ESA has been maintaining and developing further NAVIPEDIA with up-to-date information.
- NAVIPEDIA is today extensively used by universities and Galileo application developers.
- NAVIPEDIA is also used as reference as part of the European Satellite Navigation Conference (ESNC) for the GNSS application developers
- An APP version of NAVIPEDIA (for both Android and iOS operational systems) is currently under development. This should be ready by the end of 2016.
- By October 2016, <u>more than 1 million visits</u> received on NAVIPEDIA website so far s(<u>www.navipedia.org</u>)
- Most visited articles are on GNSS fundamentals and GNSS applications.



NAVIPEDIA and ICG



- ESA is pleased to offer NAVIPEDIA as a solid and global reference in GNSS education.
- ESA encourages the ICG Community to participate in the further development of NAVIPEDIA by reviewing and contribu to profile International Committee on Global Navigation Satellite Systems of NAVIPEDI

ESA UNCLASSIFIED For Official Use

